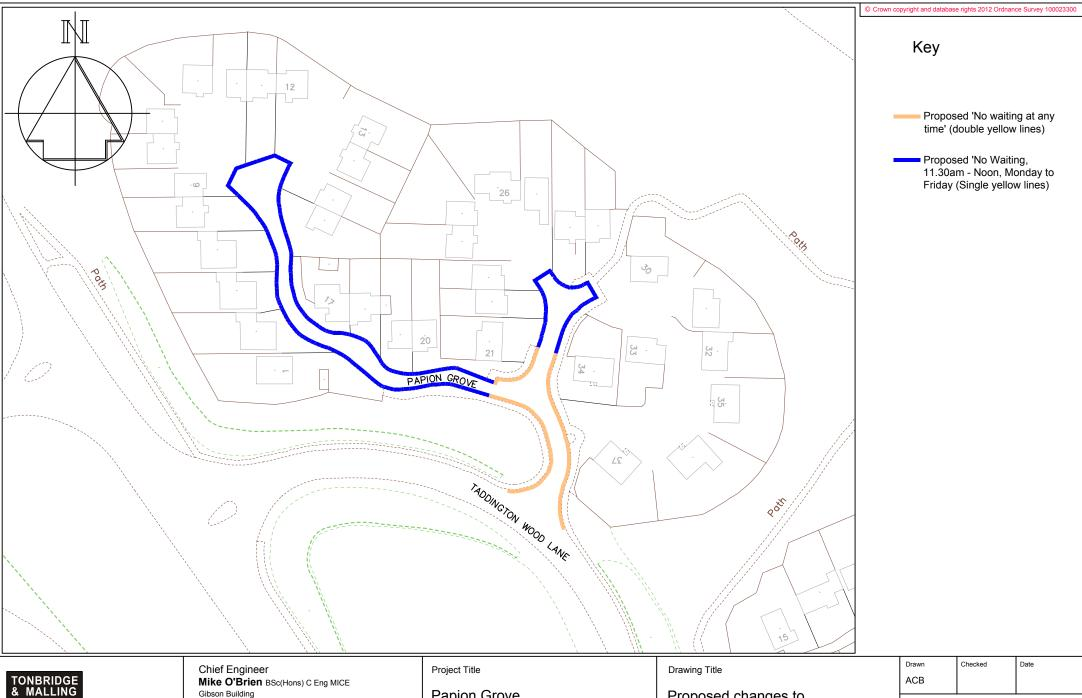


\_\_\_\_

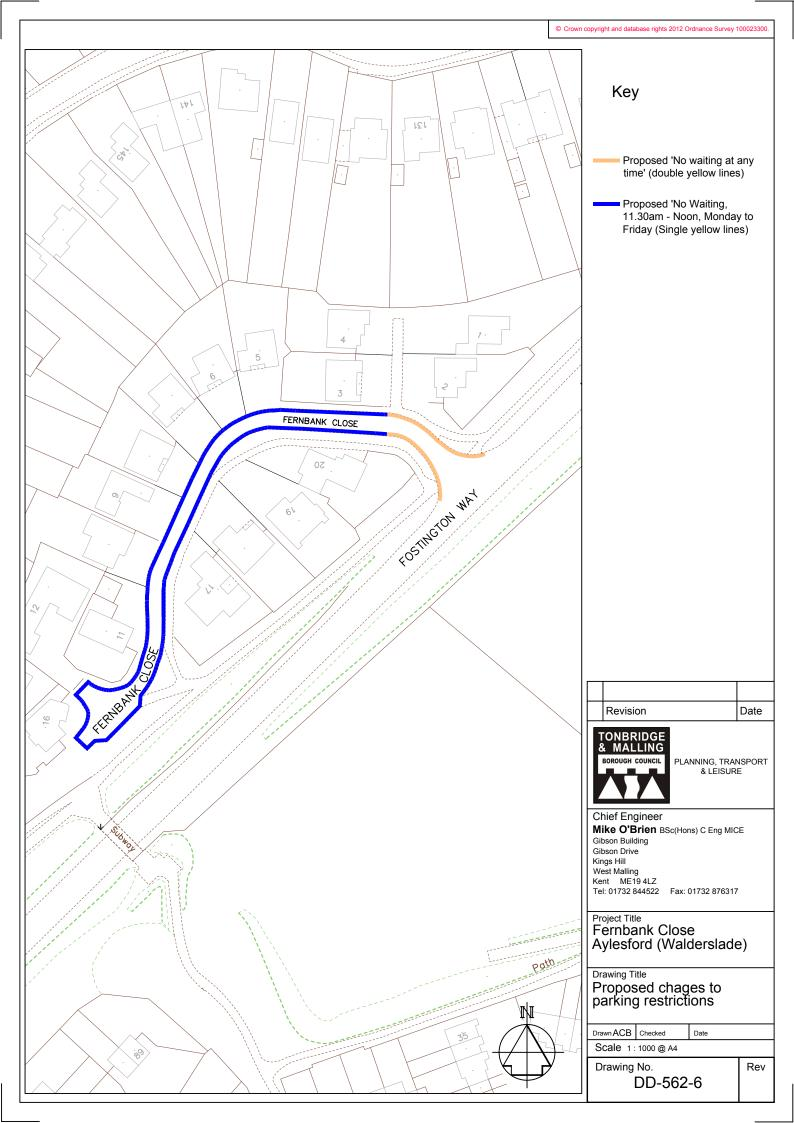


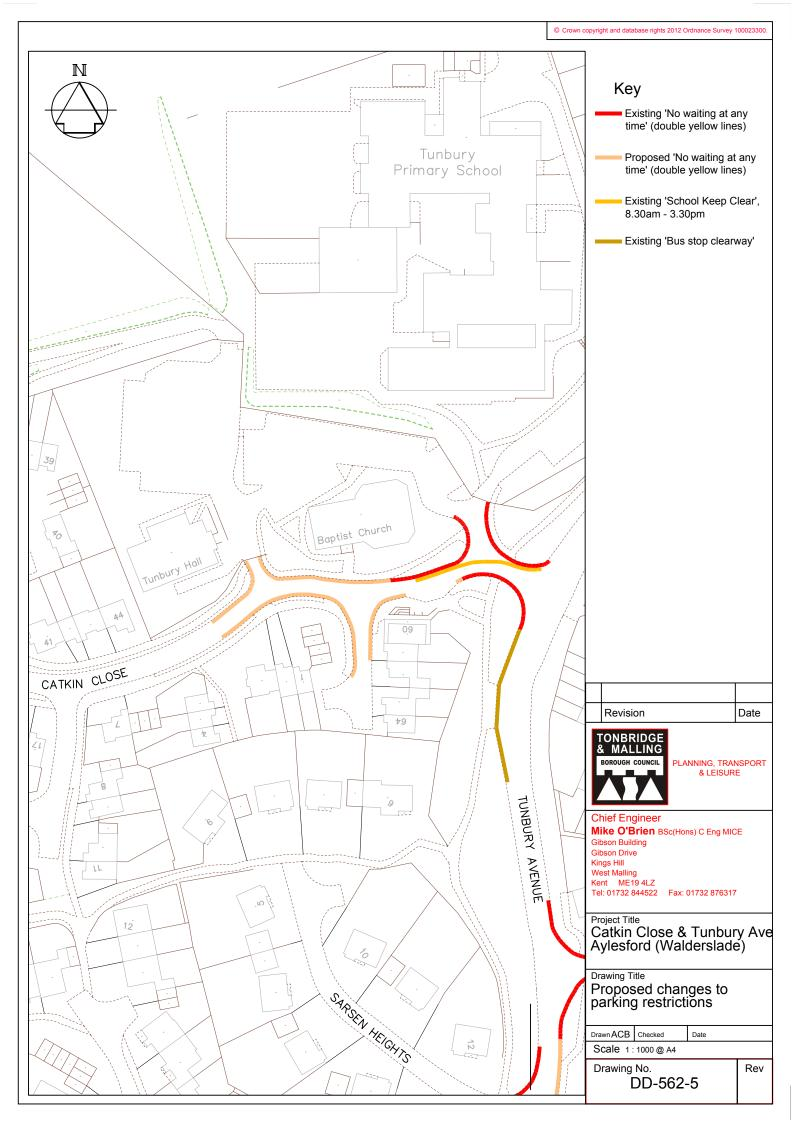
NBRIDGE MALLING	
ROUGH COUNCIL	PLANNING, TRANSPORT & LEISURE

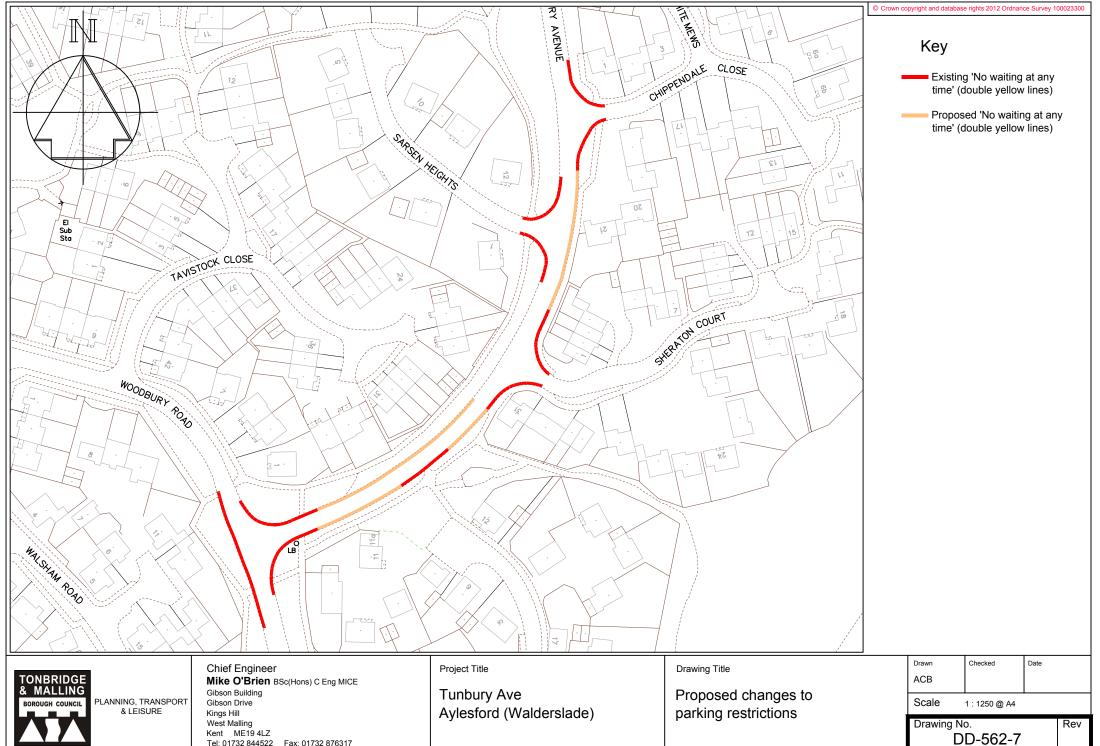
Chief Engineer Mike O'Brien BSc(Hons) C Eng MICE Gibson Building Gibson Drive Kings Hill West Malling Kent ME19 4LZ Tel: 01732 844522 Fax: 01732 876317

Papion Grove Aylesford (Walderslade) Proposed changes to parking restrictions

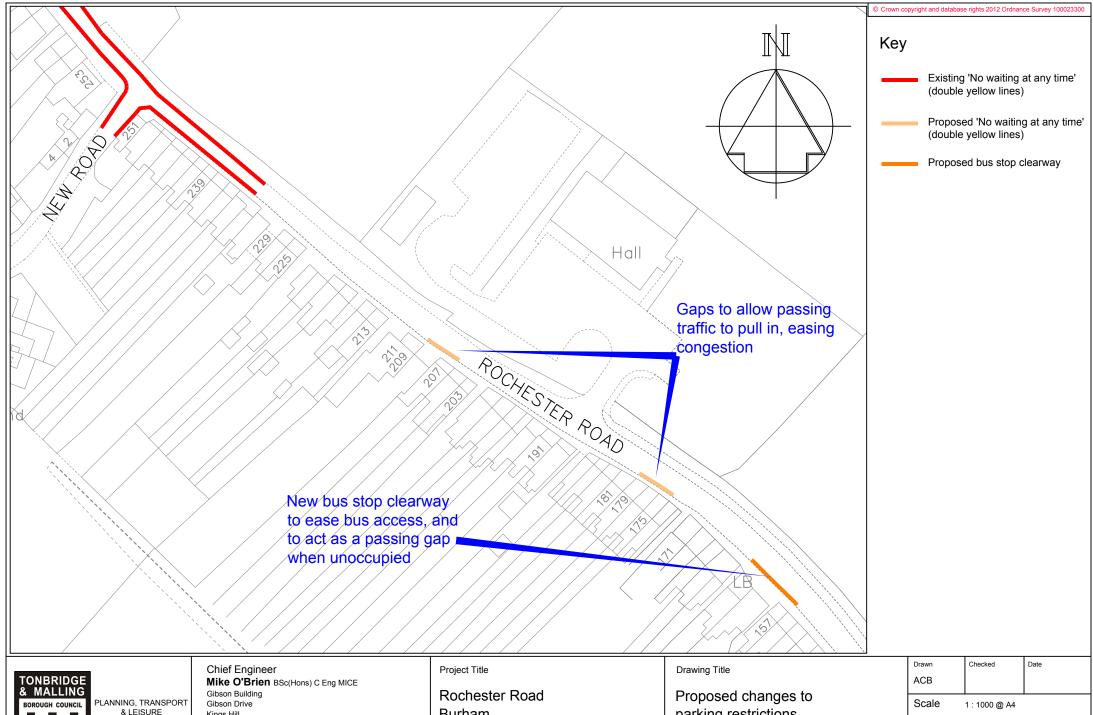
ACB		
Scale	1 : 1000 @ A4	
Drawing No D	o. D-562-7	Rev







West Malling	
Kent ME19 4LZ	
Tel: 01732 844522	Fax: 01732 876317

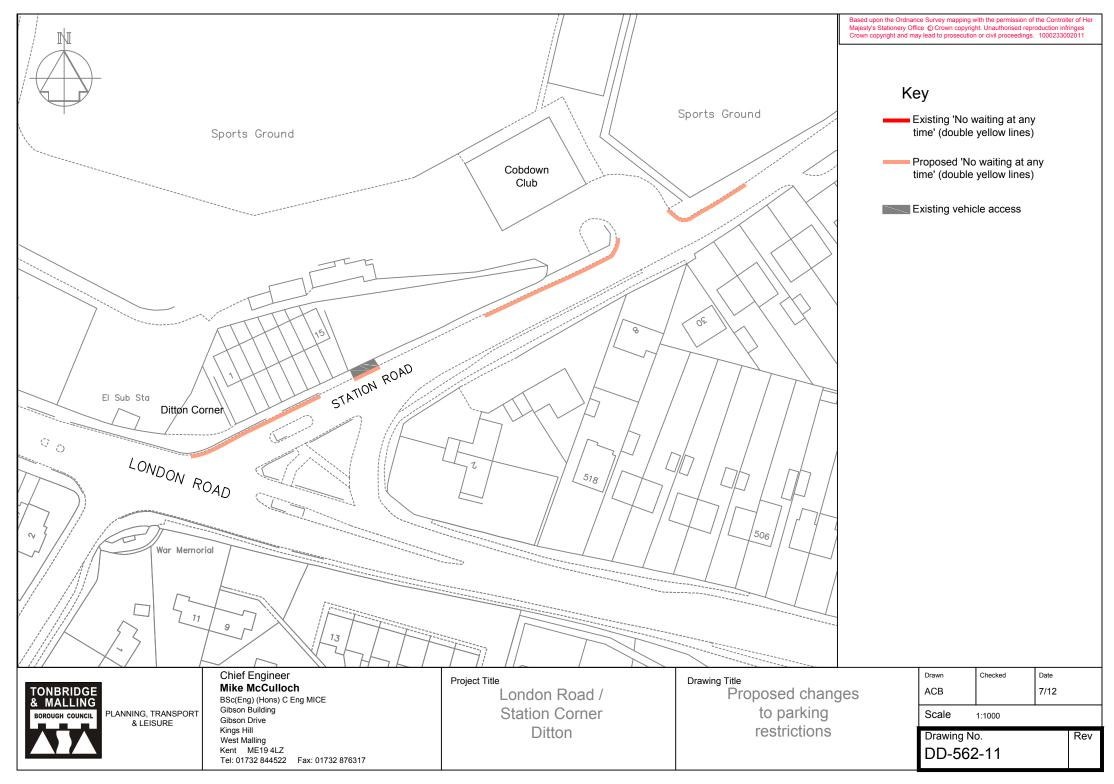


Kings Hill	
West Malling	
Kent ME19 4LZ	
Tel: 01732 844522	Fax: 01732 876317

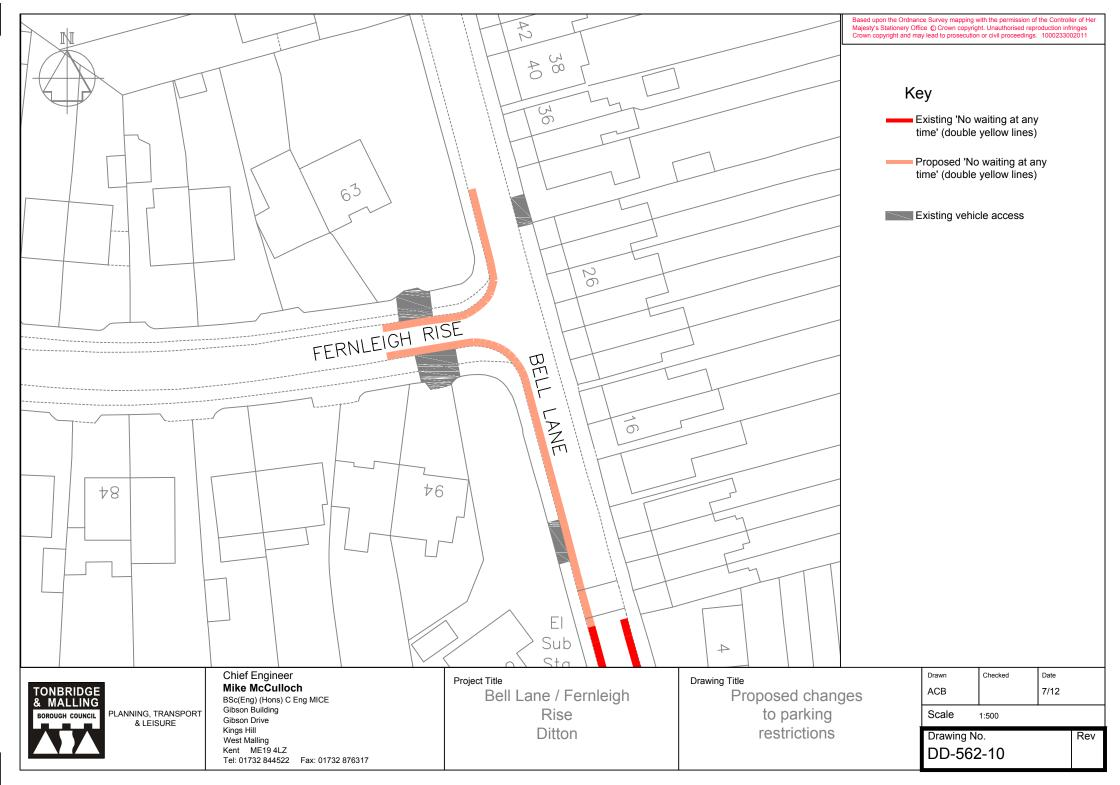


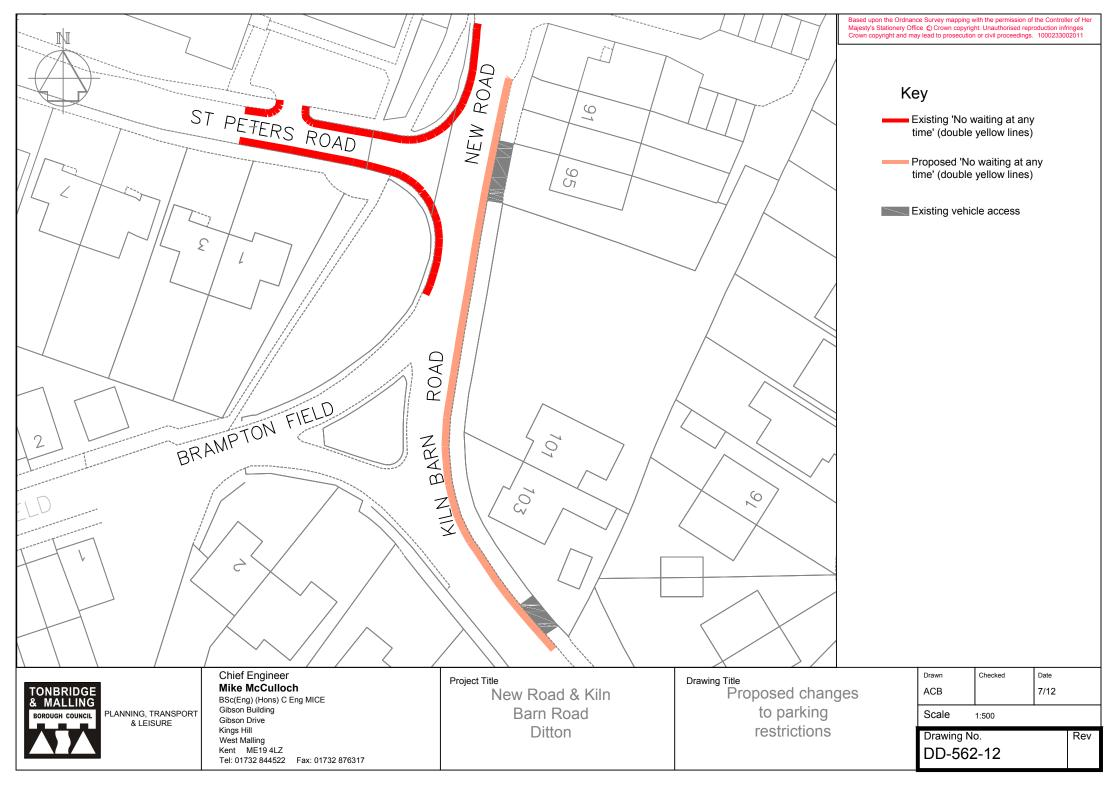
Proposed changes to
parking restrictions

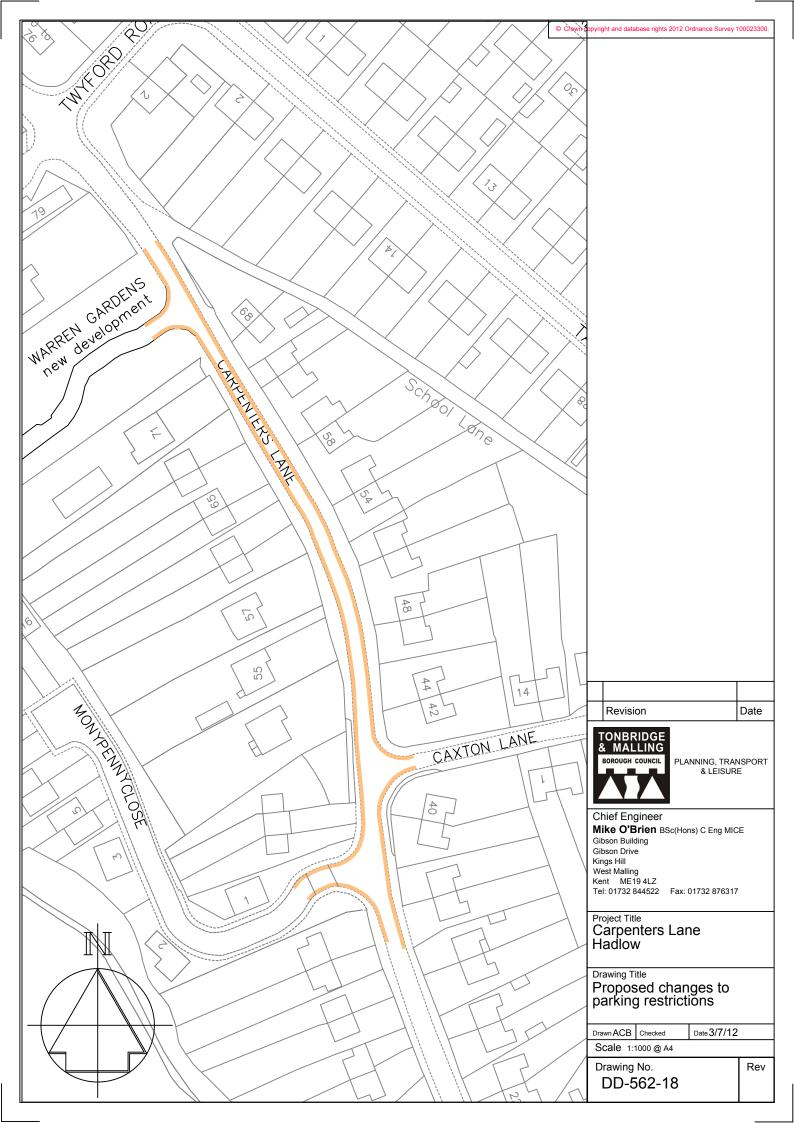
Drawing No.	Rev
DD-562-09	

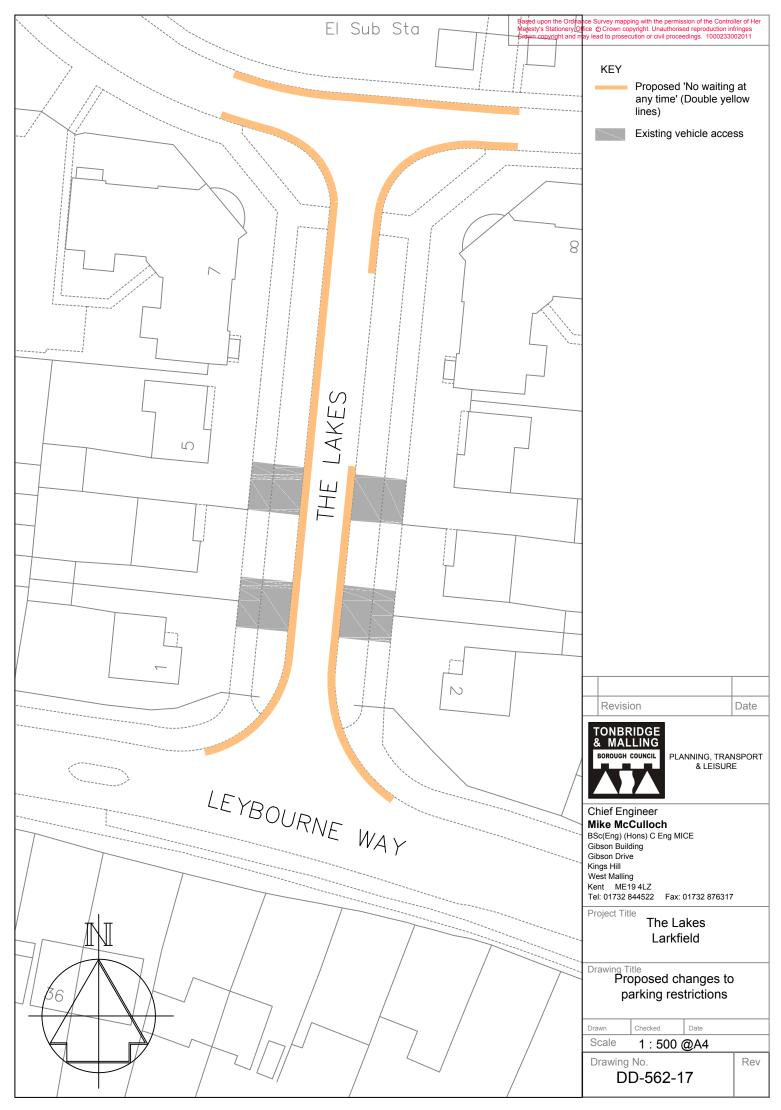


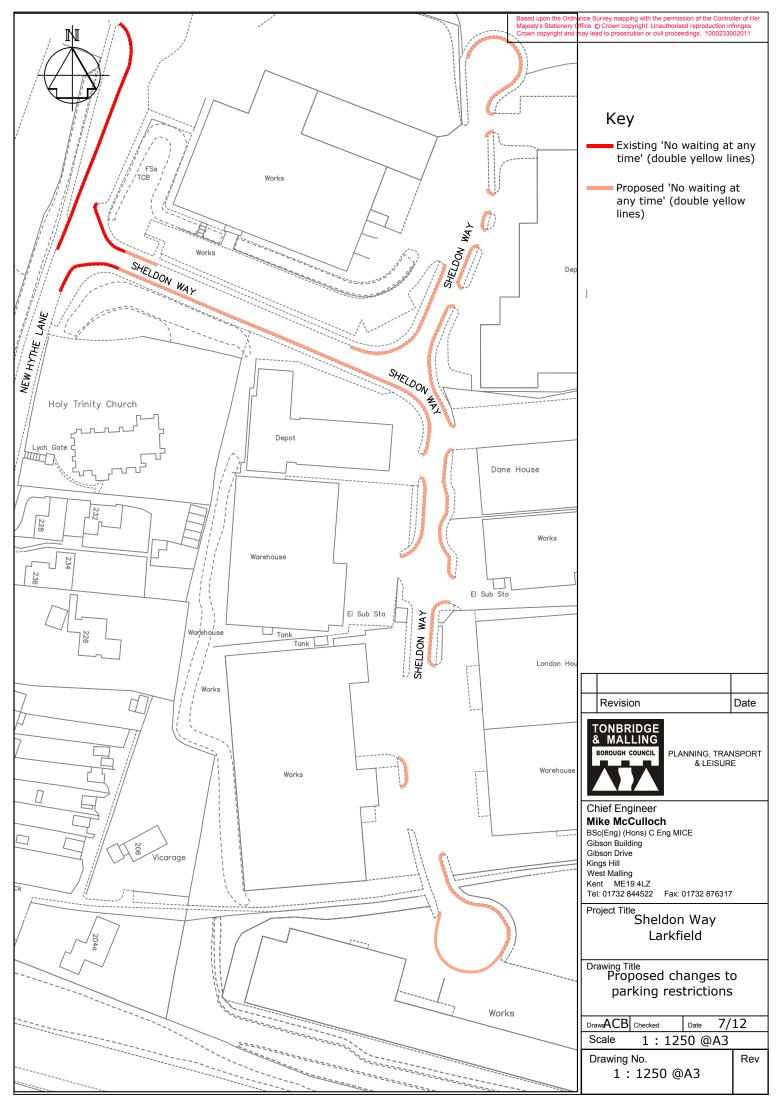
\_\_\_\_\_

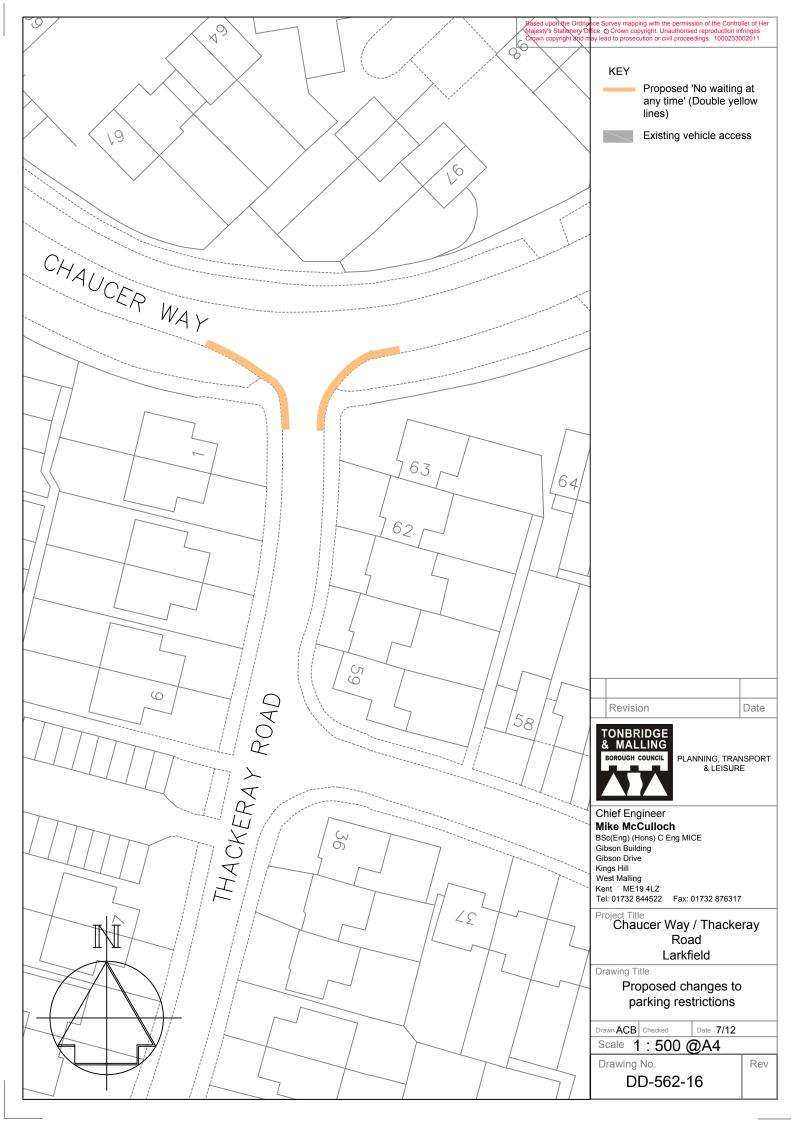


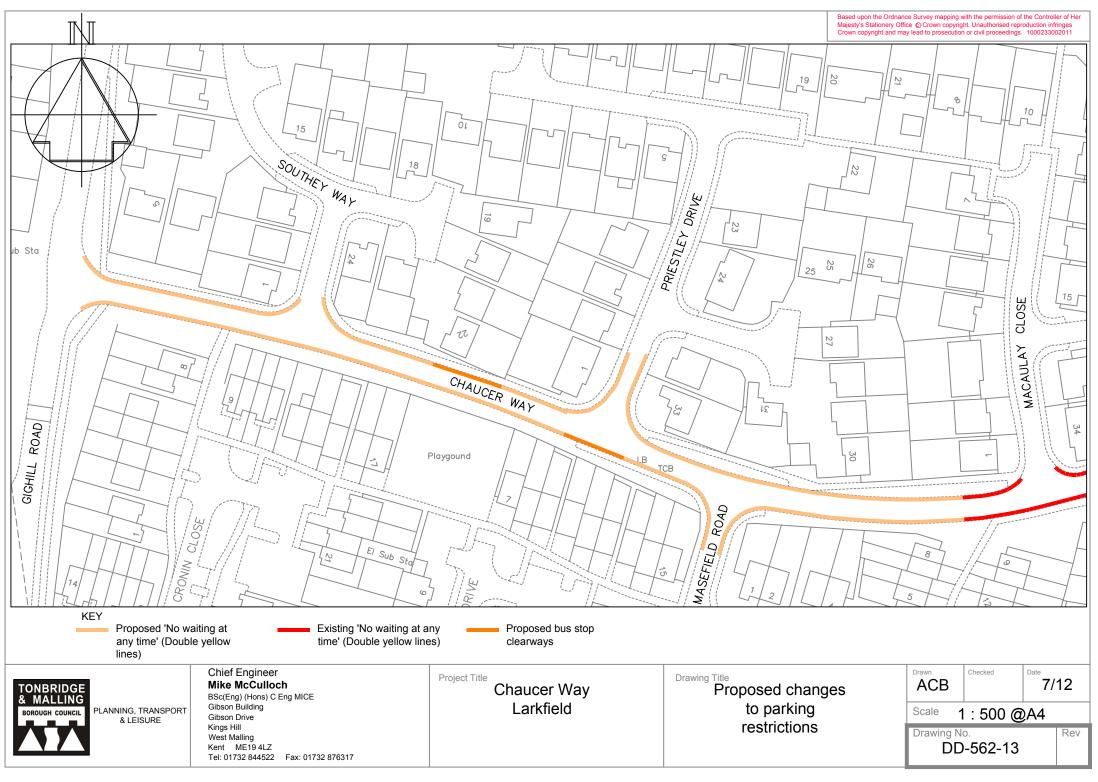


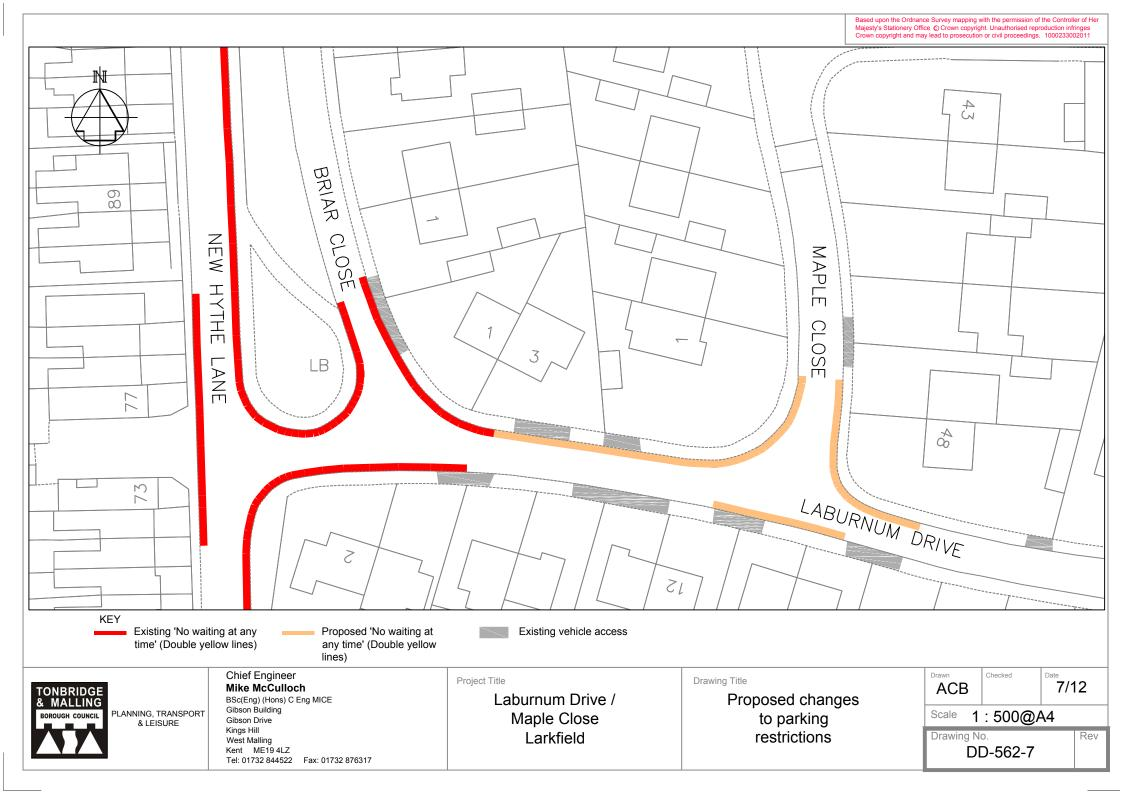


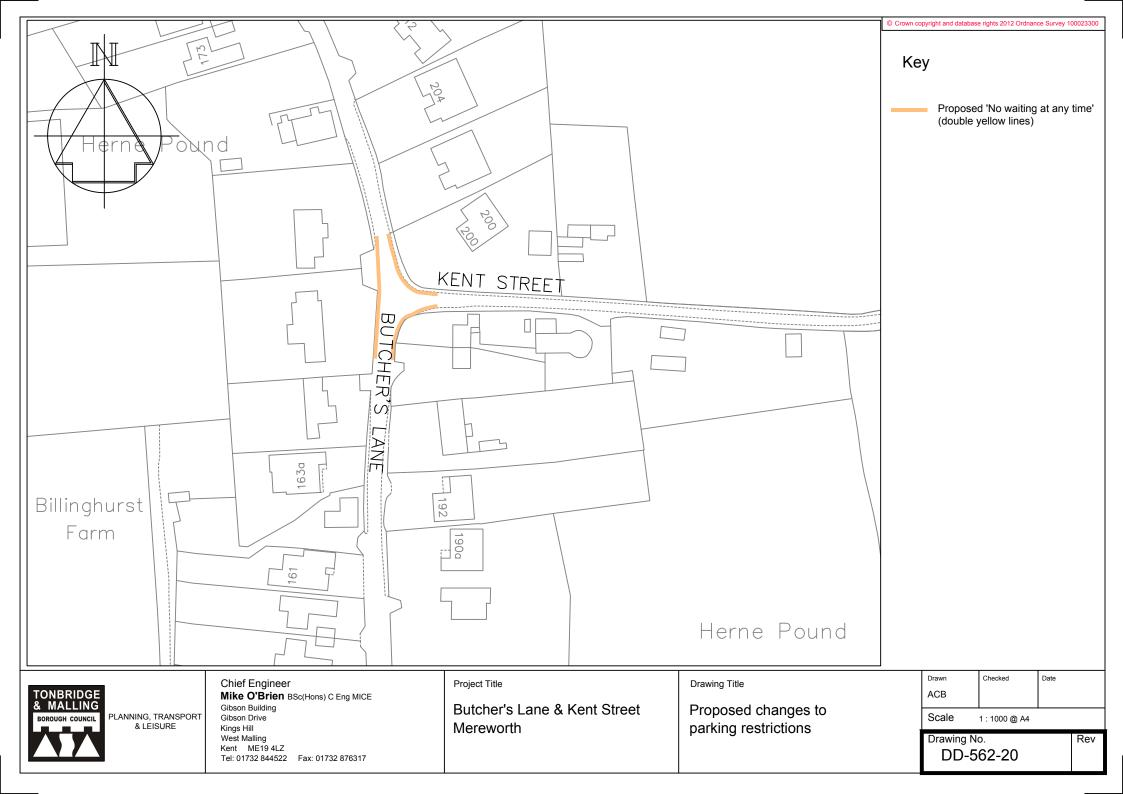


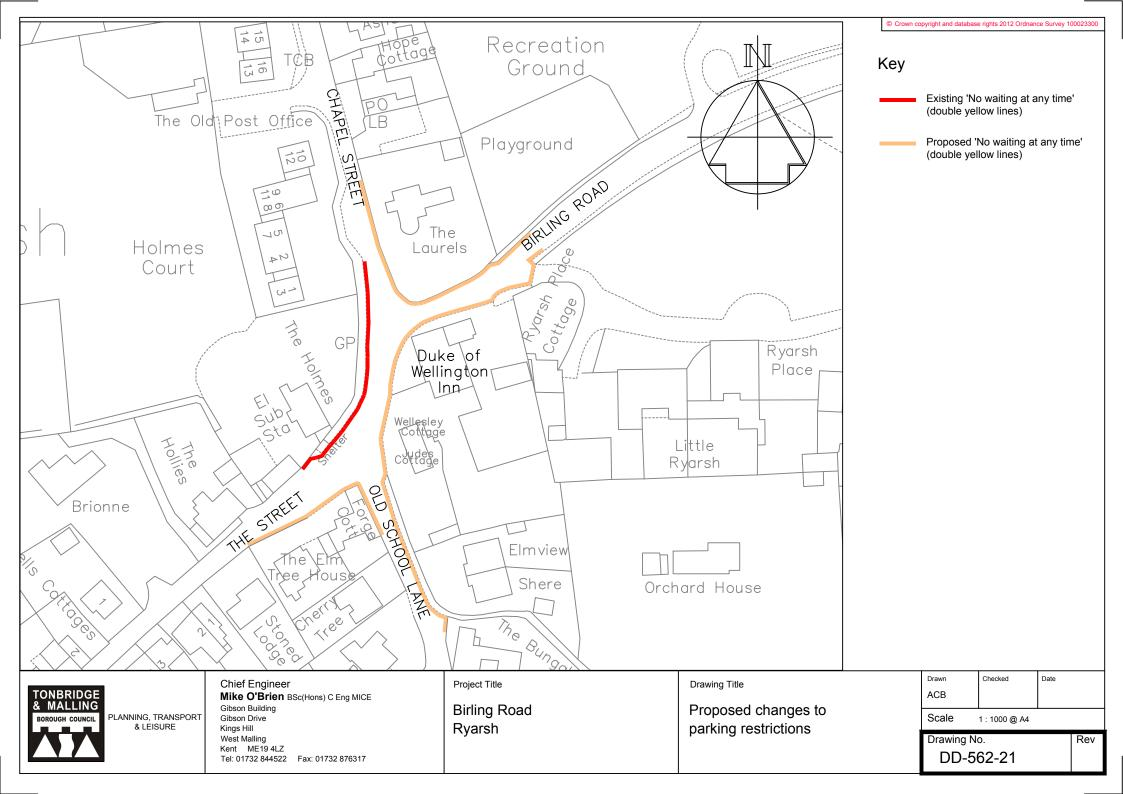


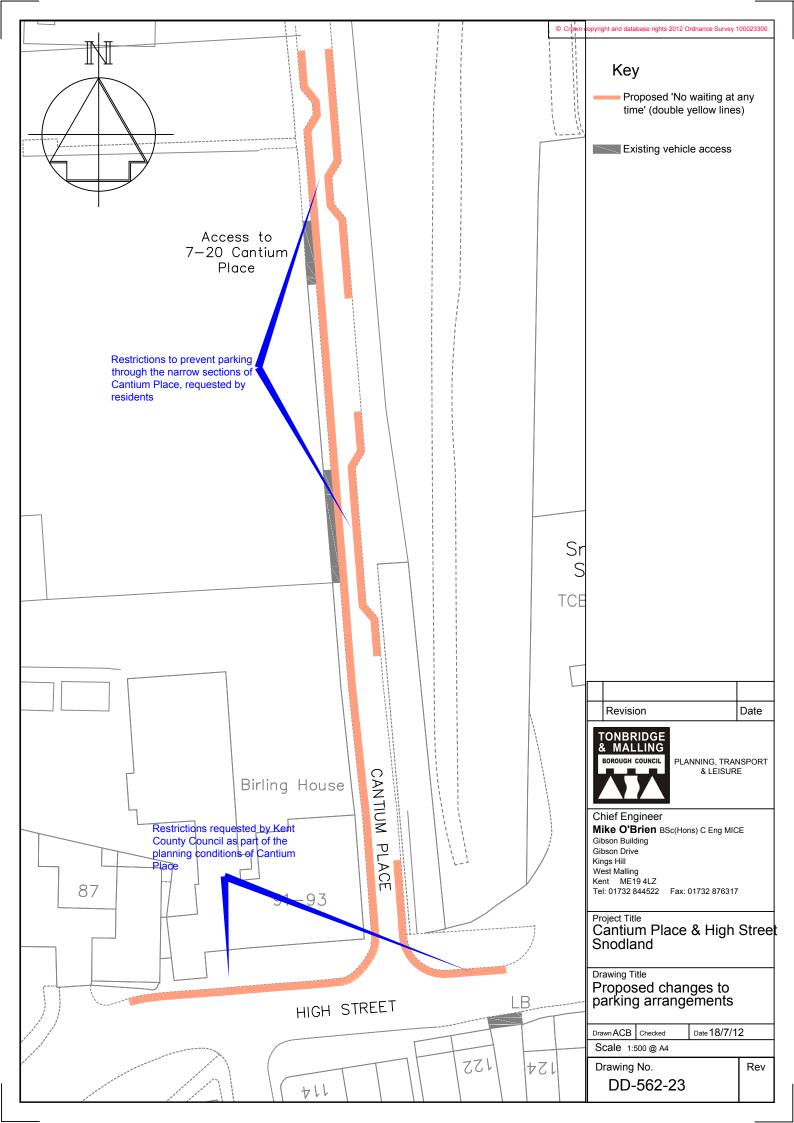


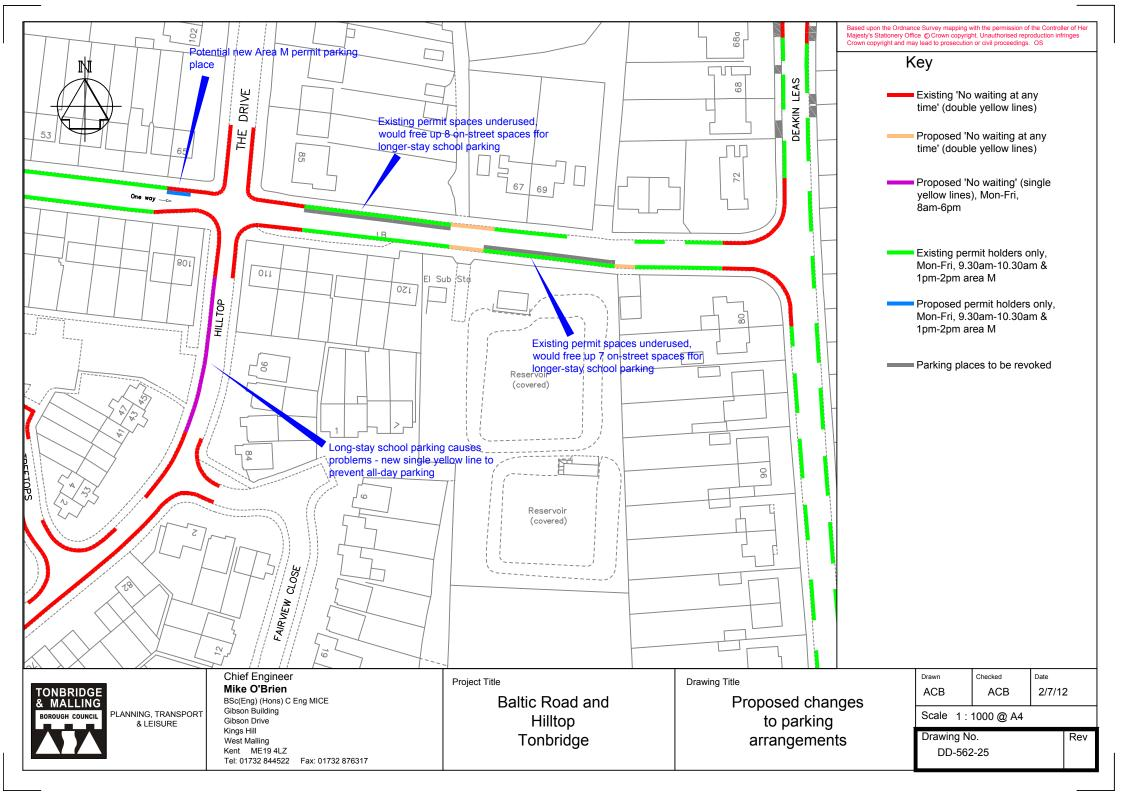


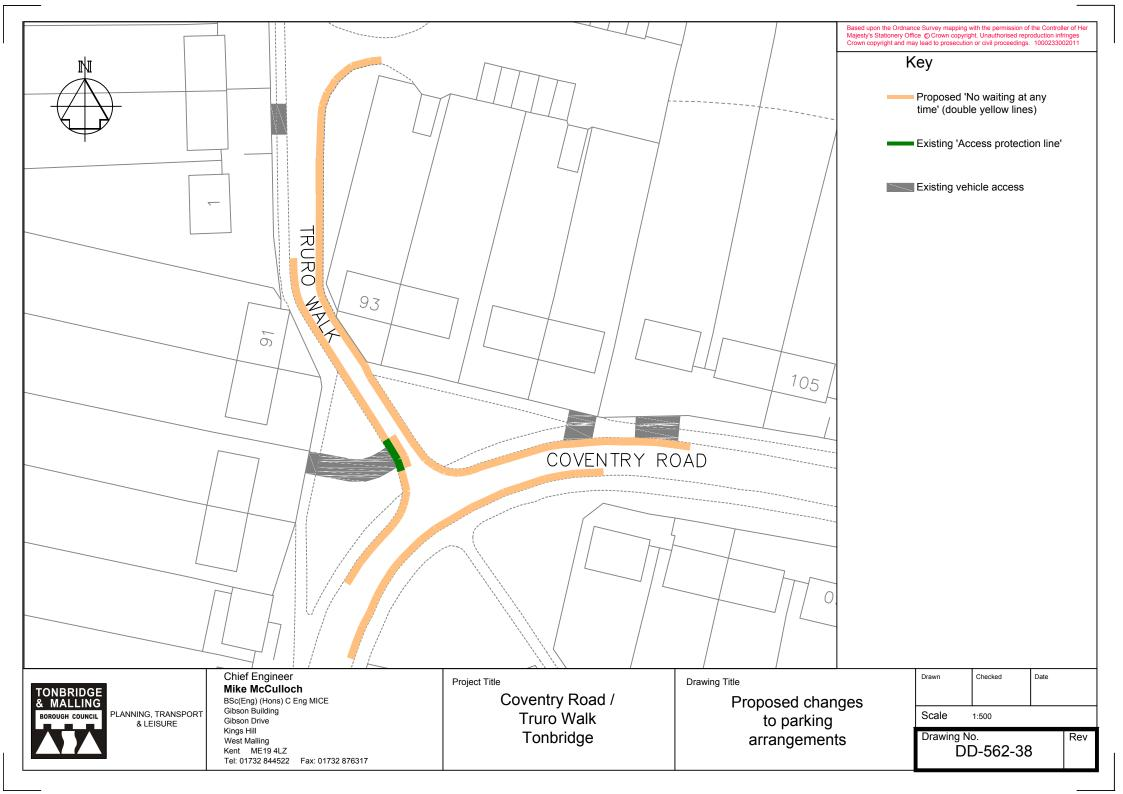


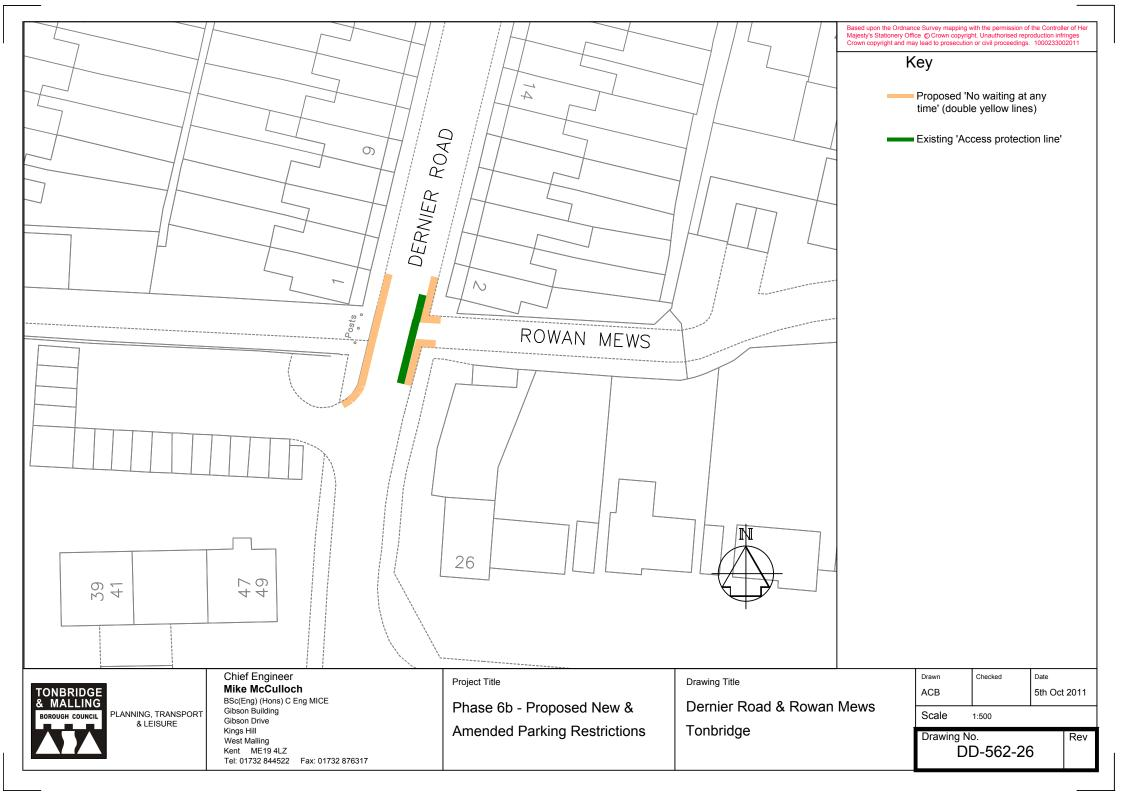


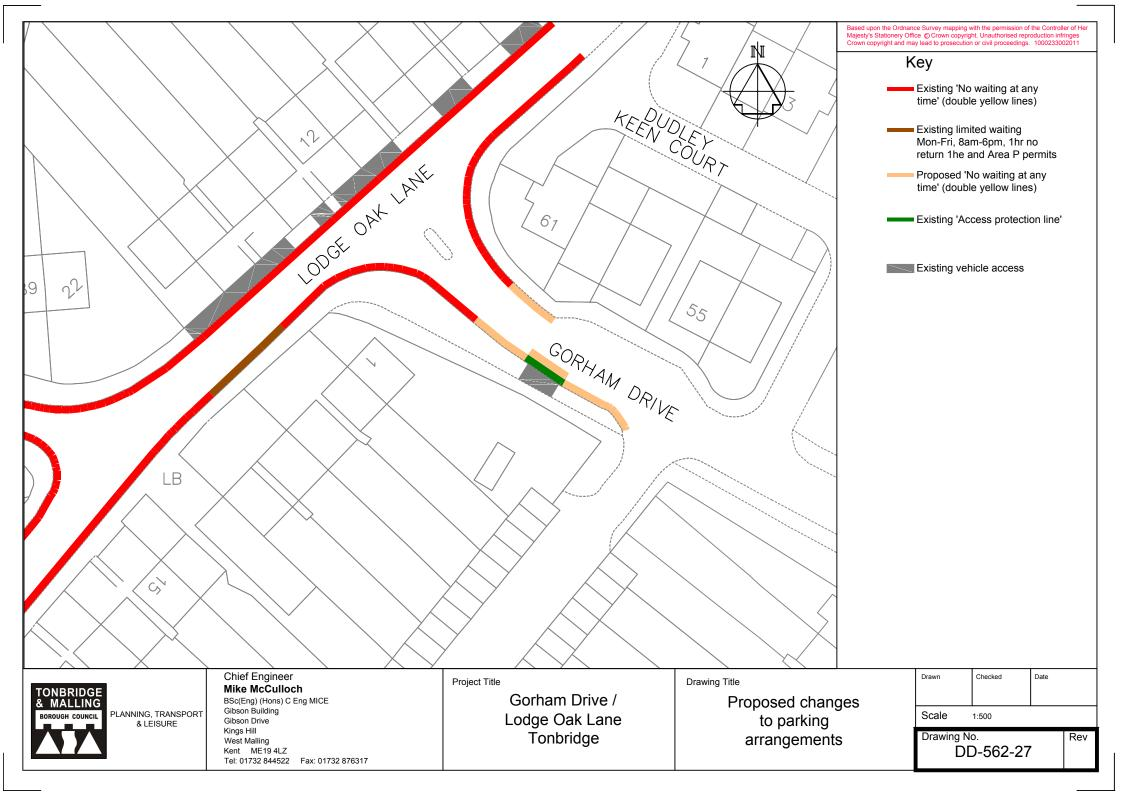


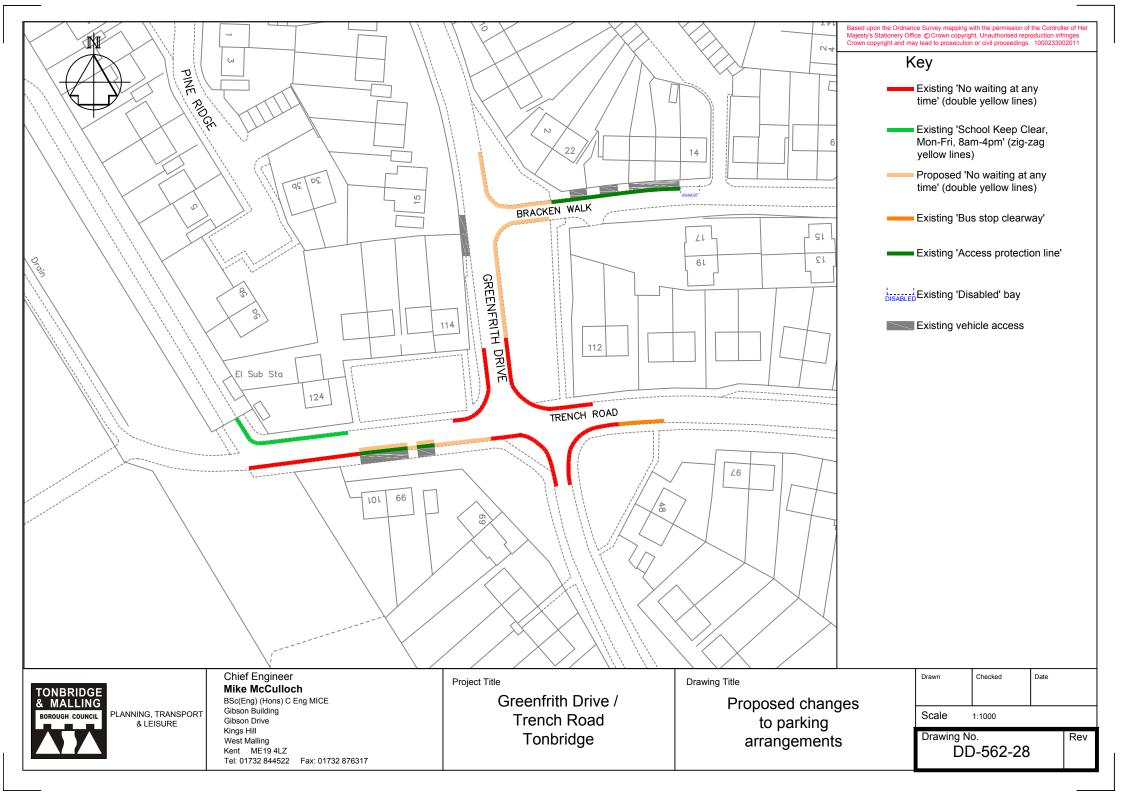


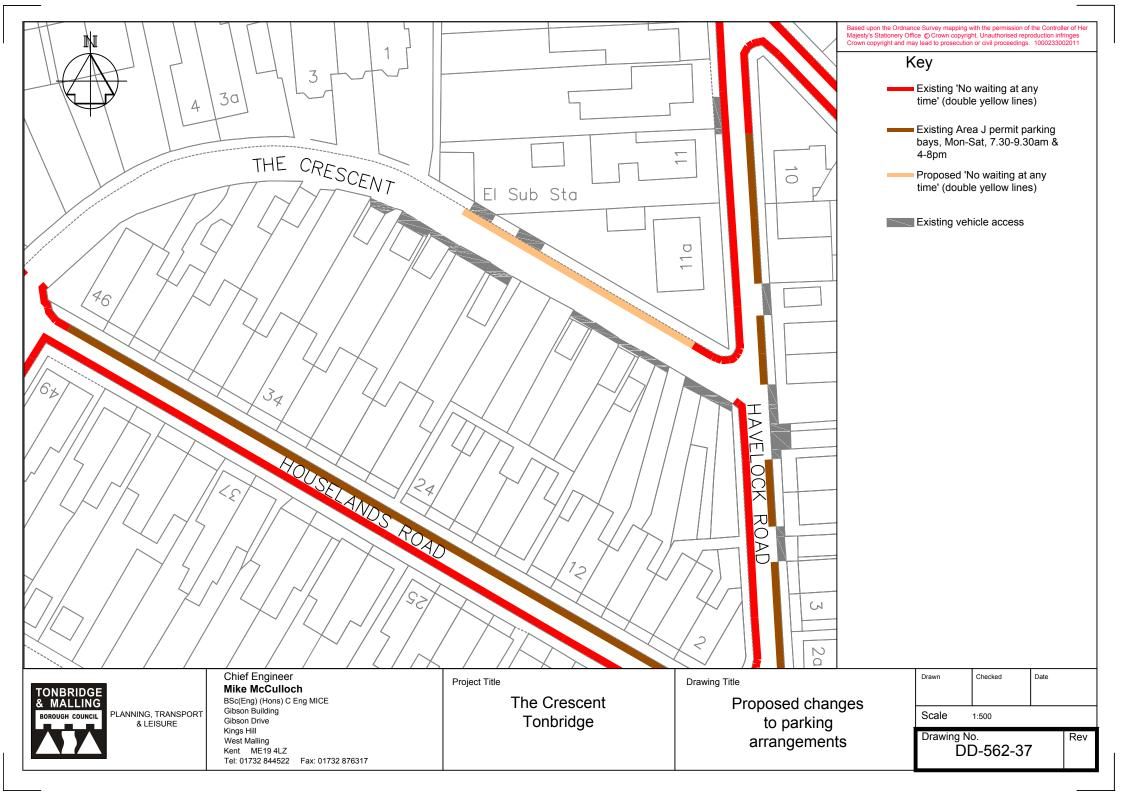


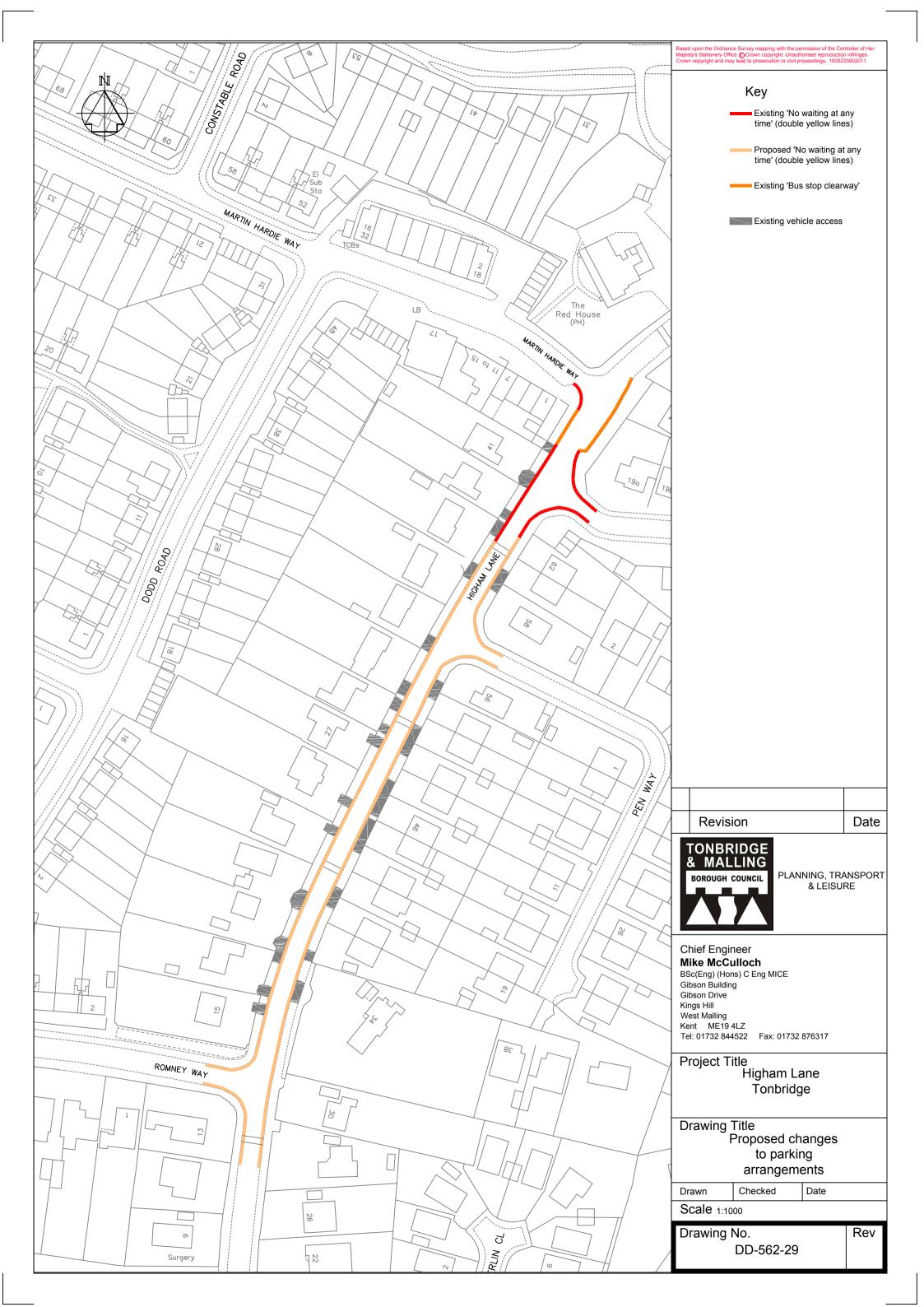


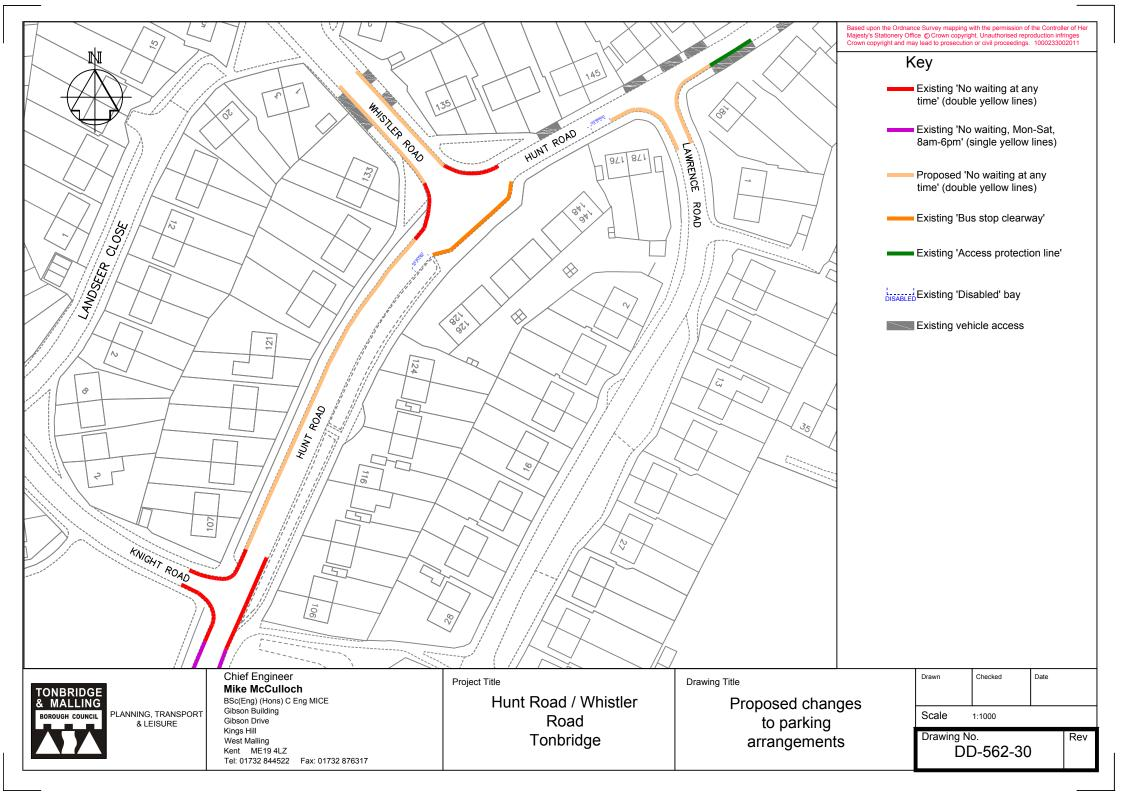


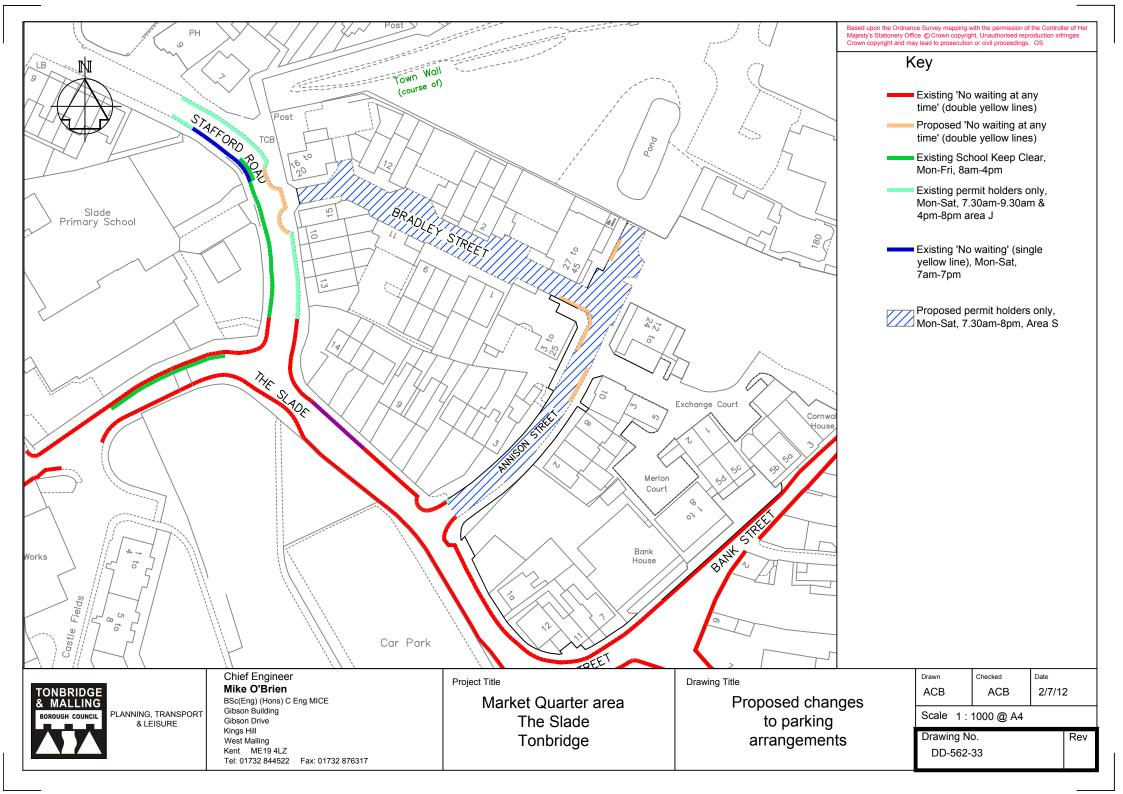


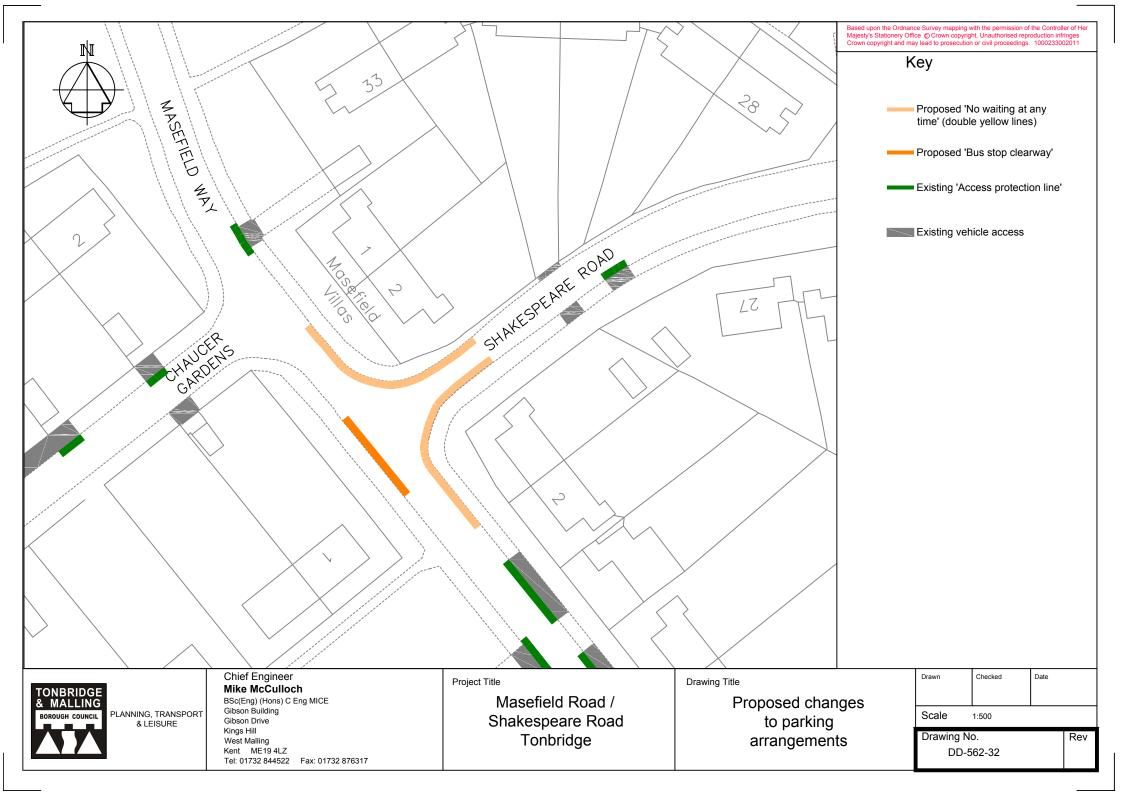


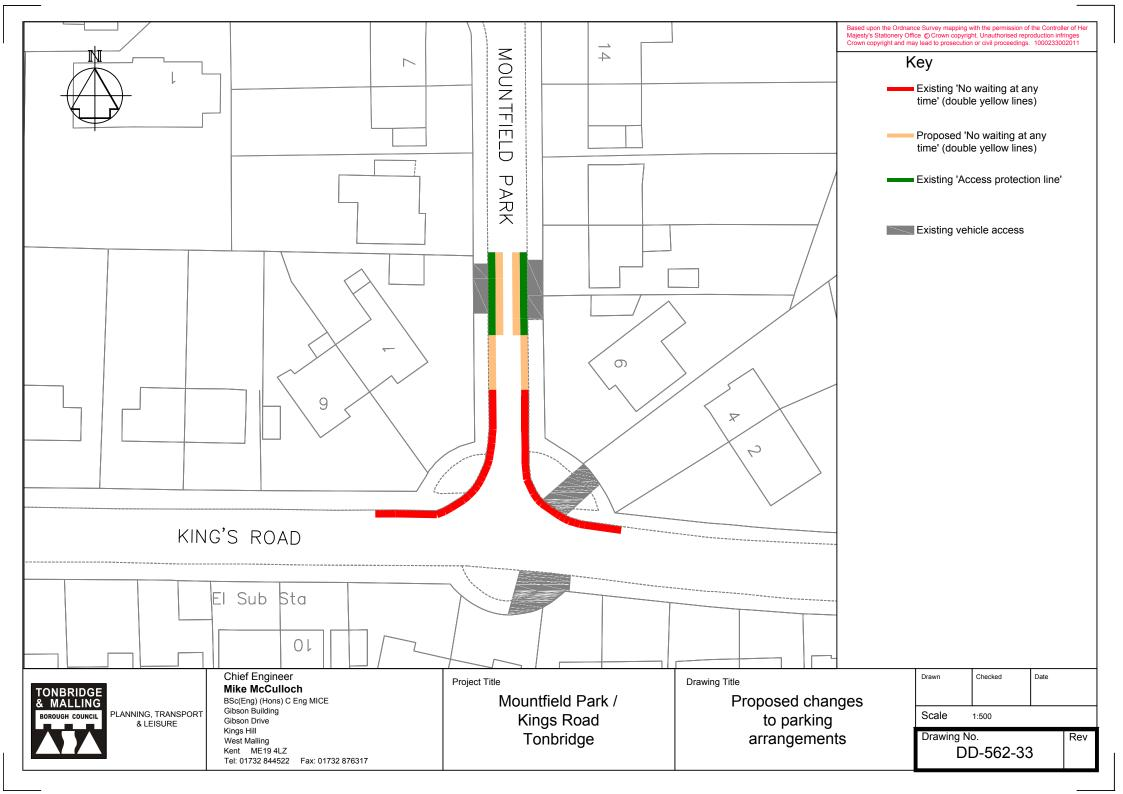


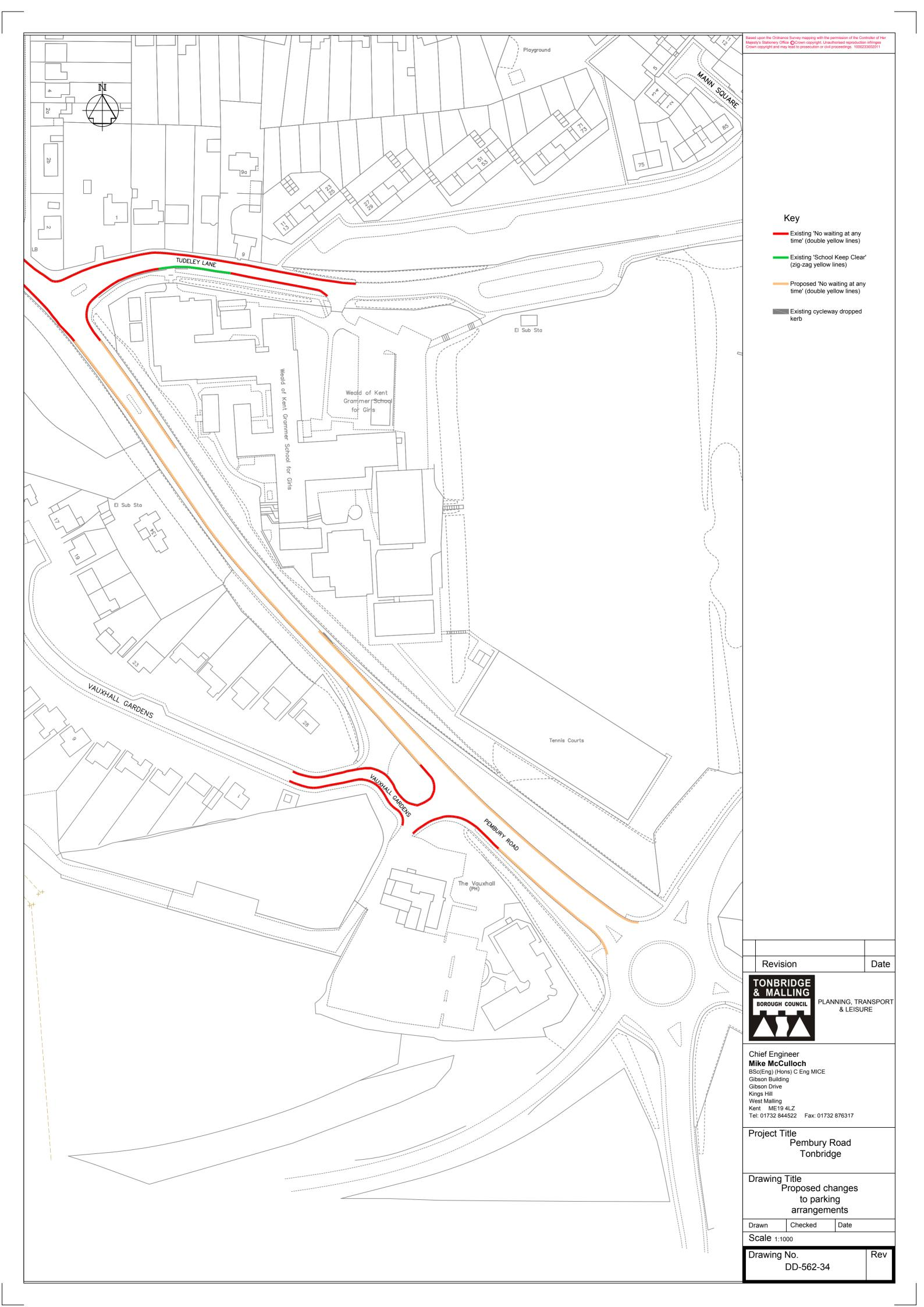


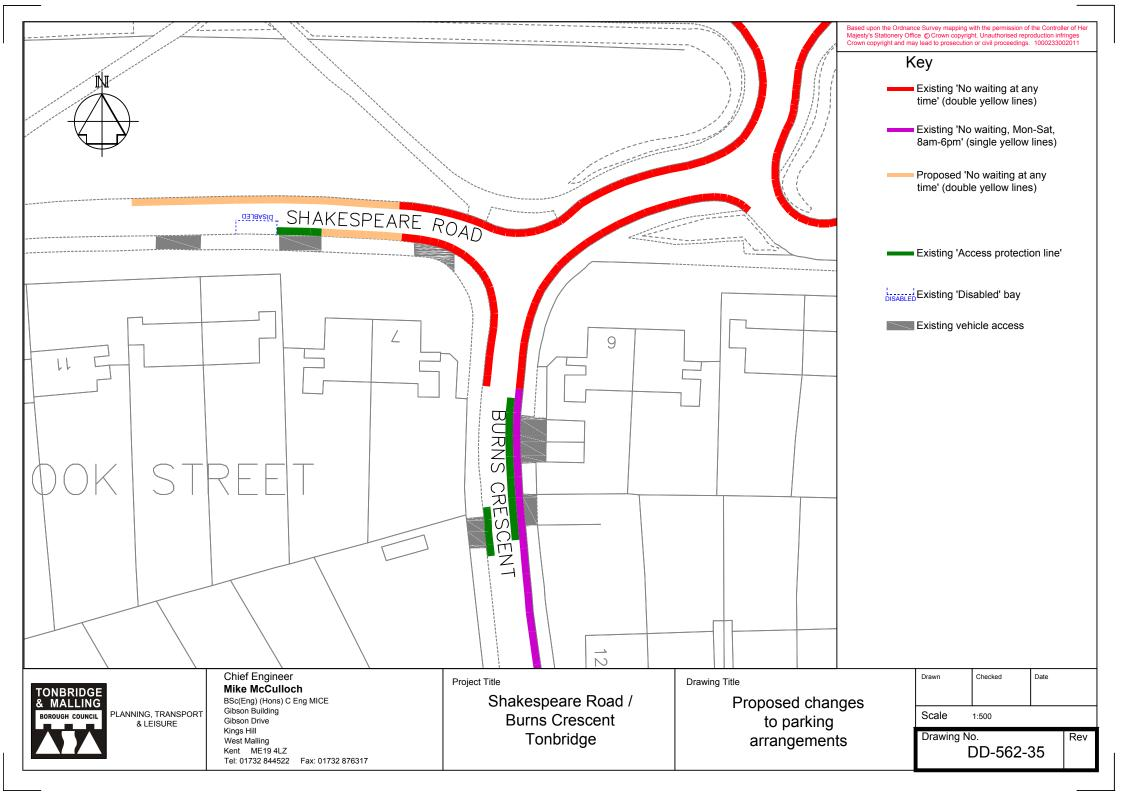


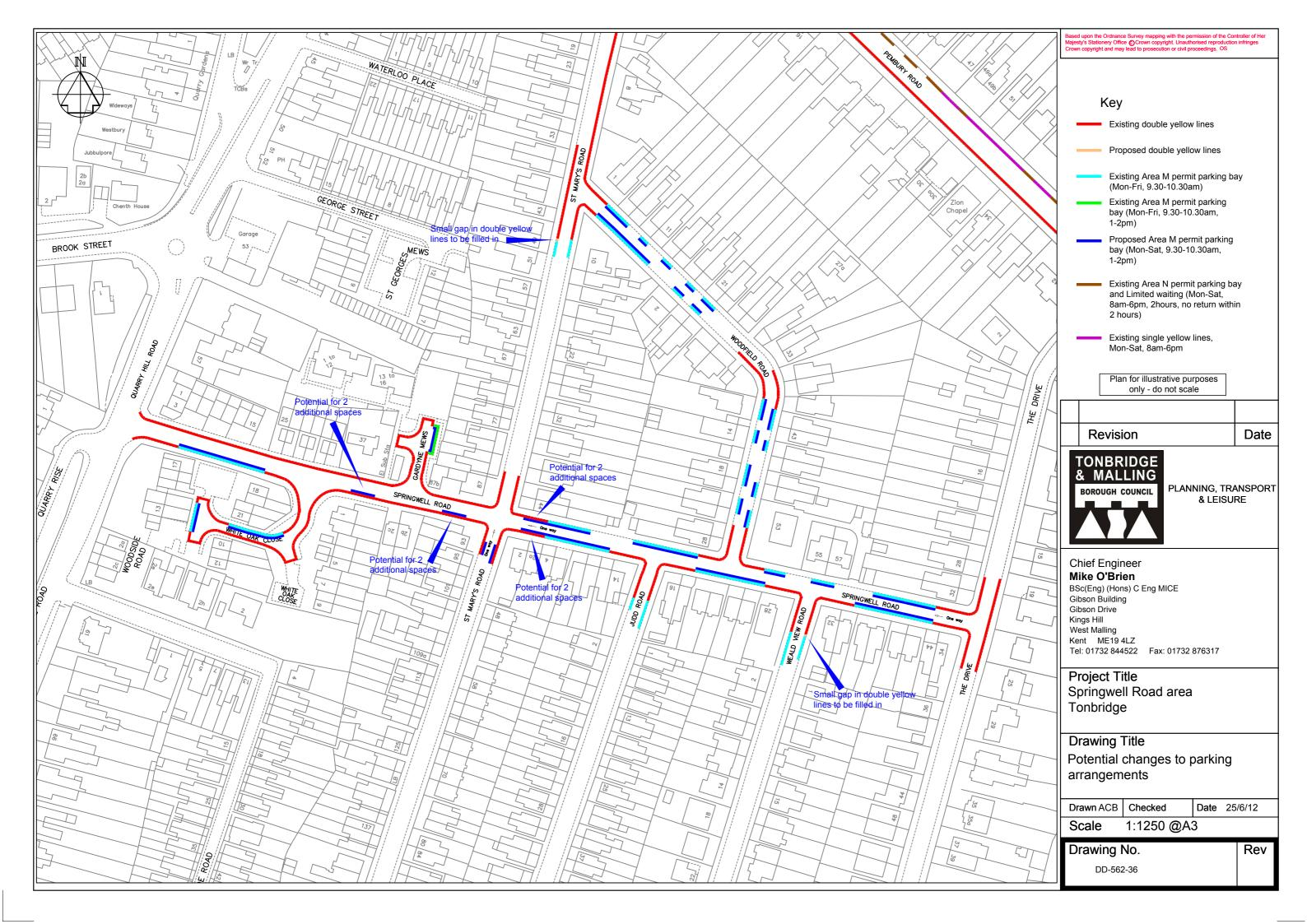


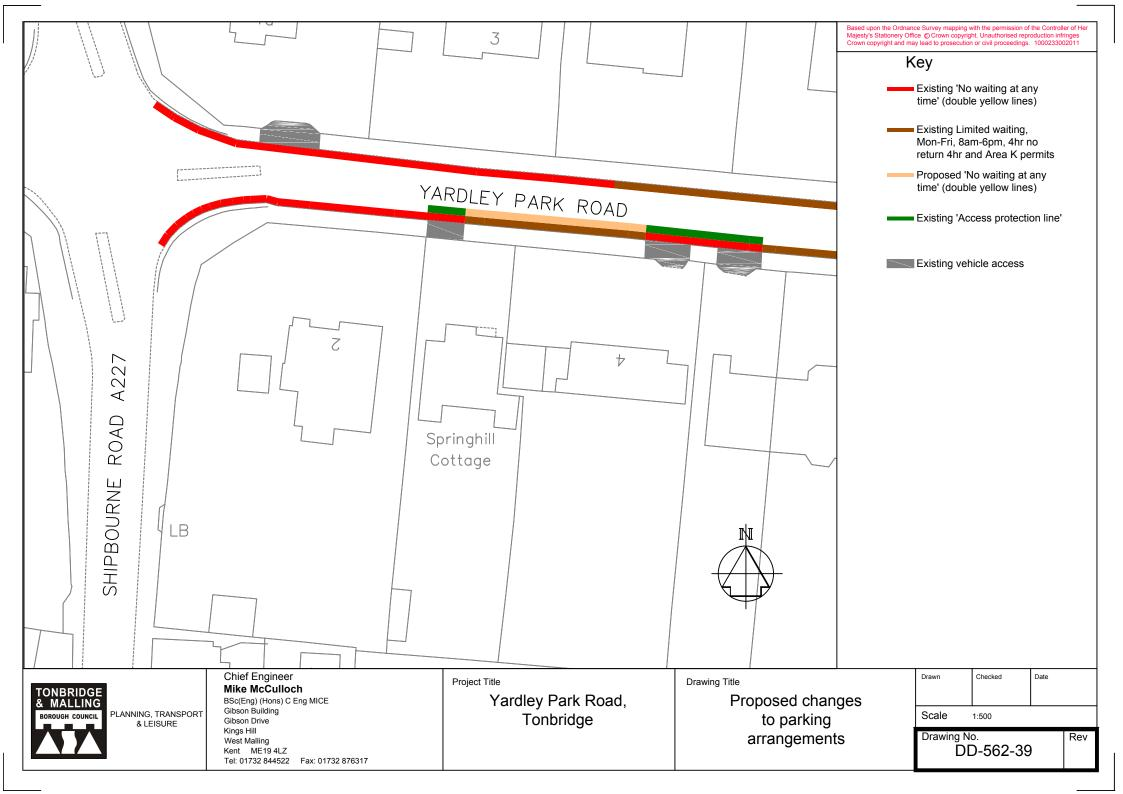


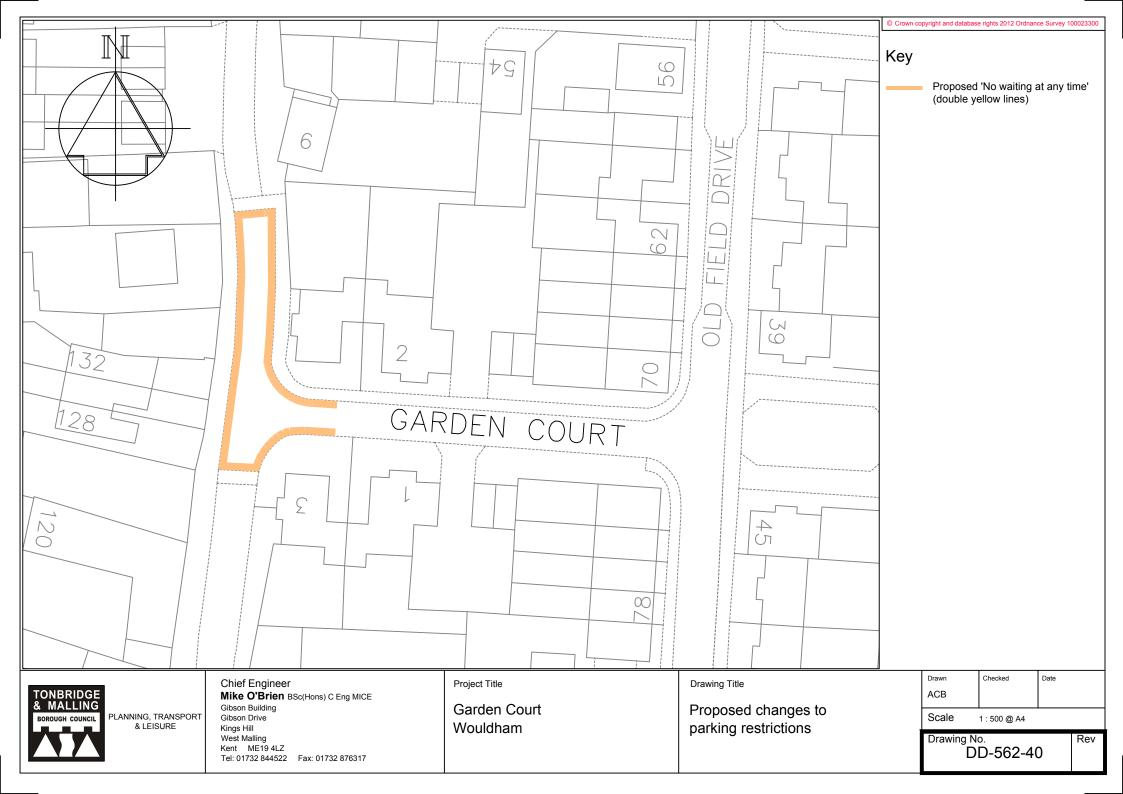


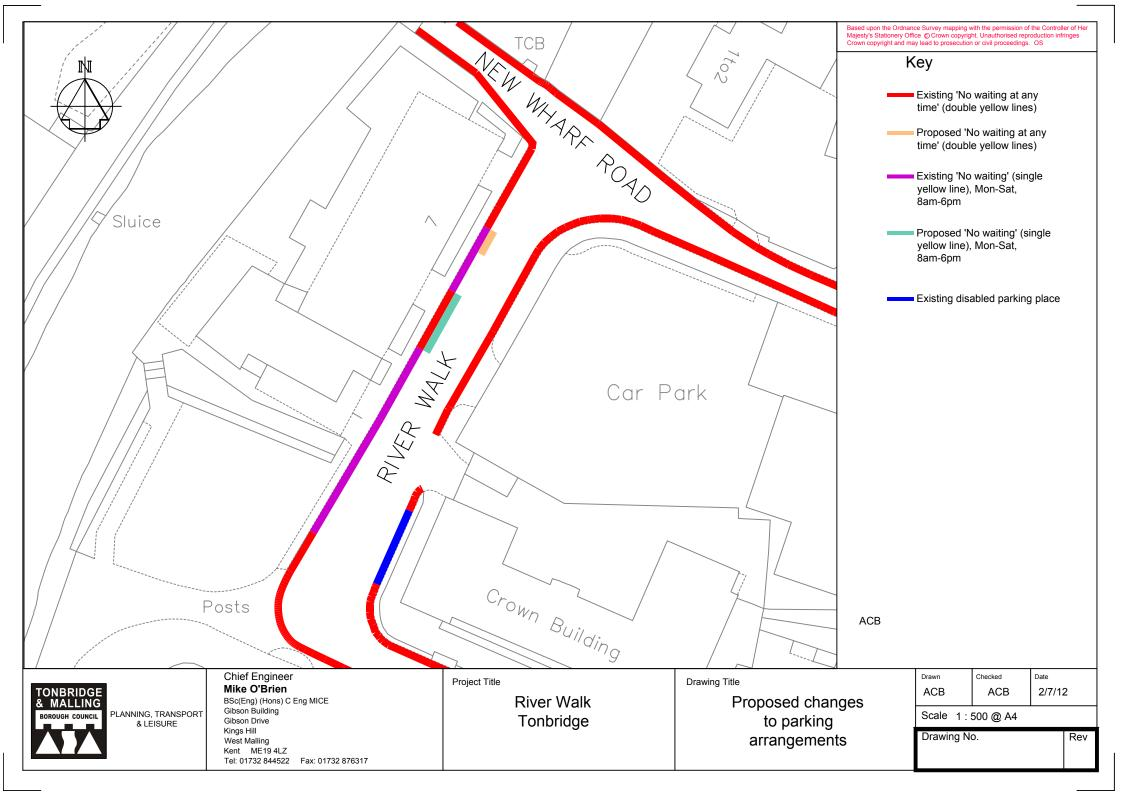


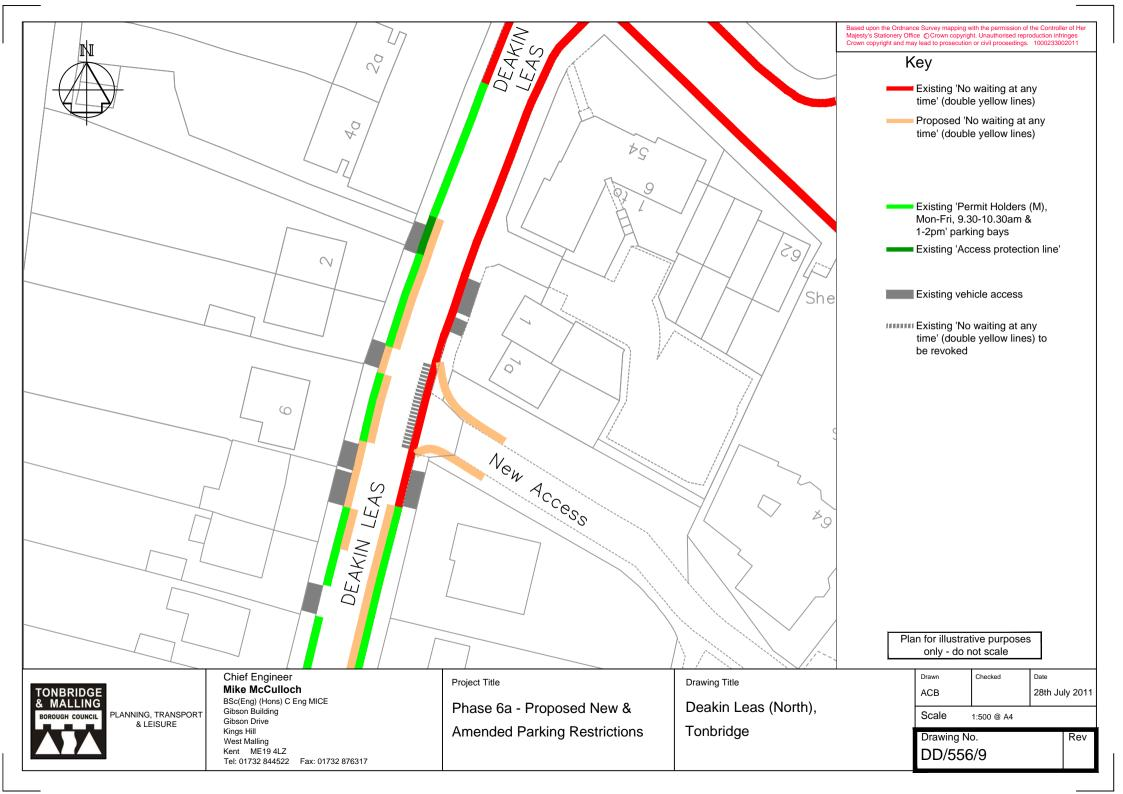


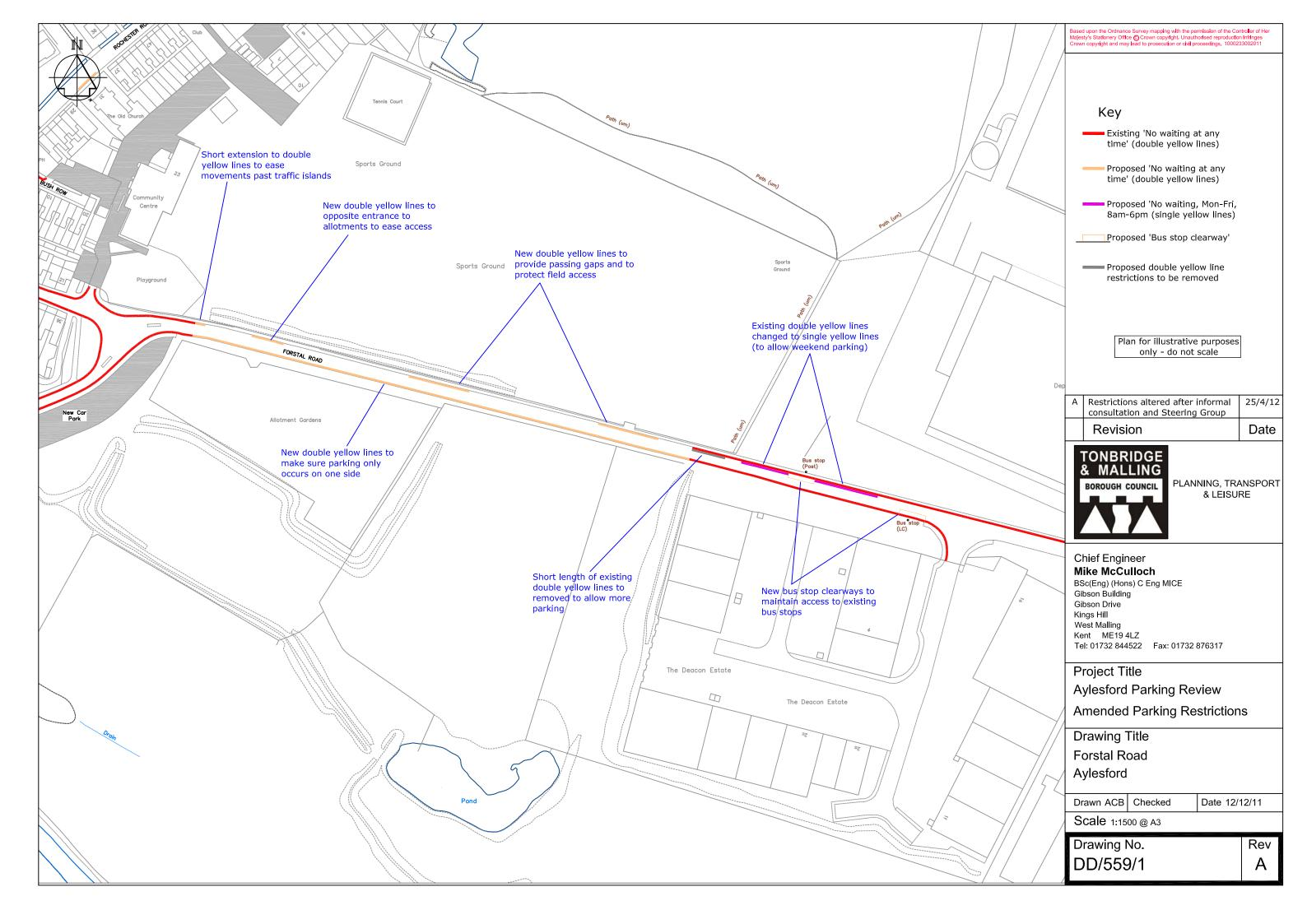


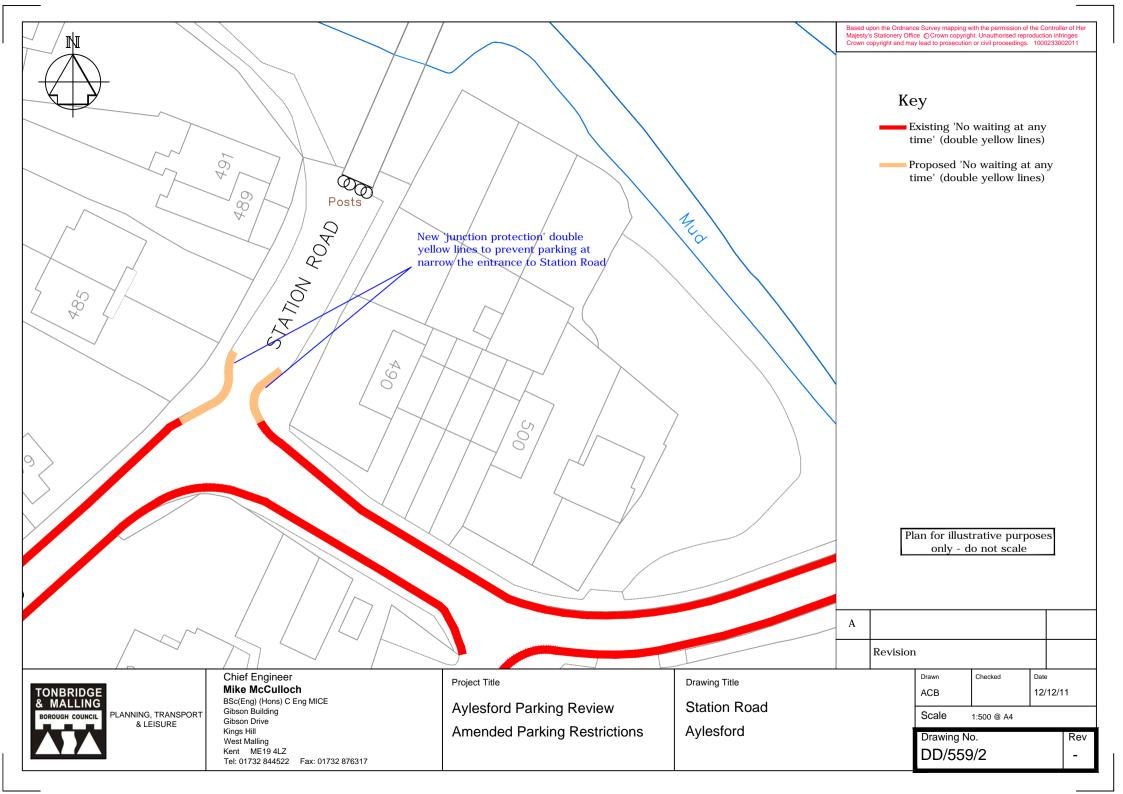


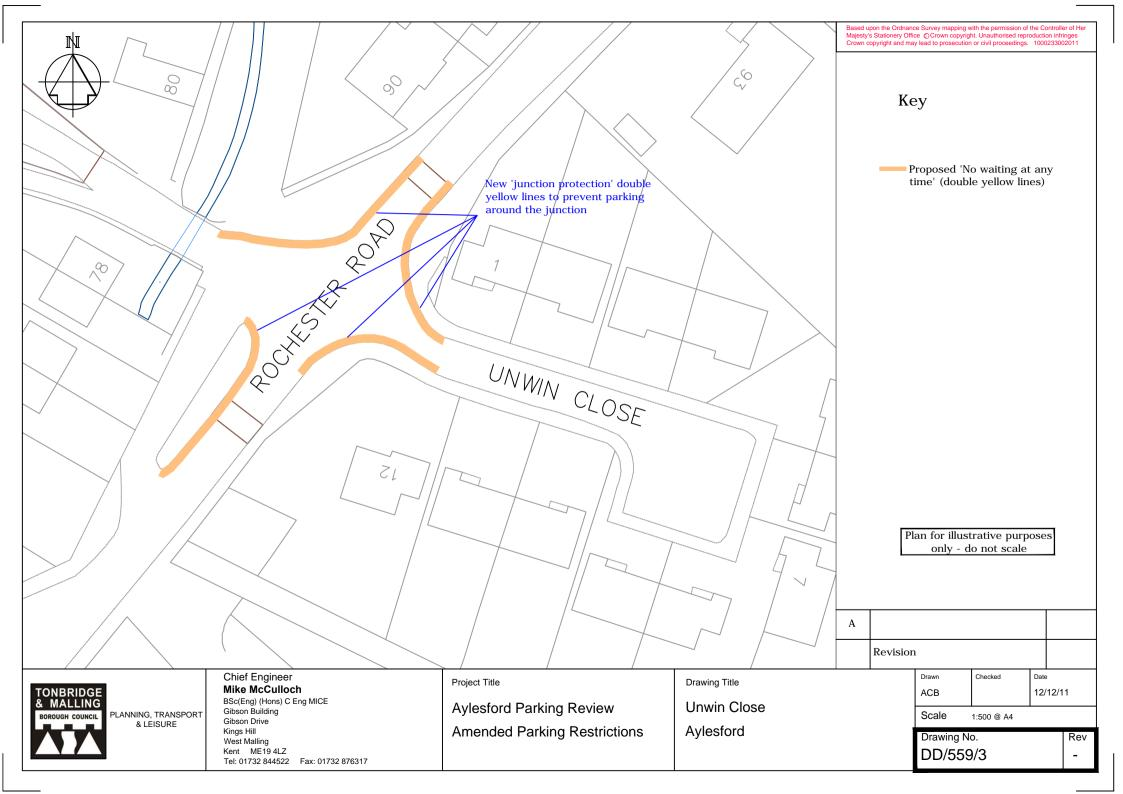


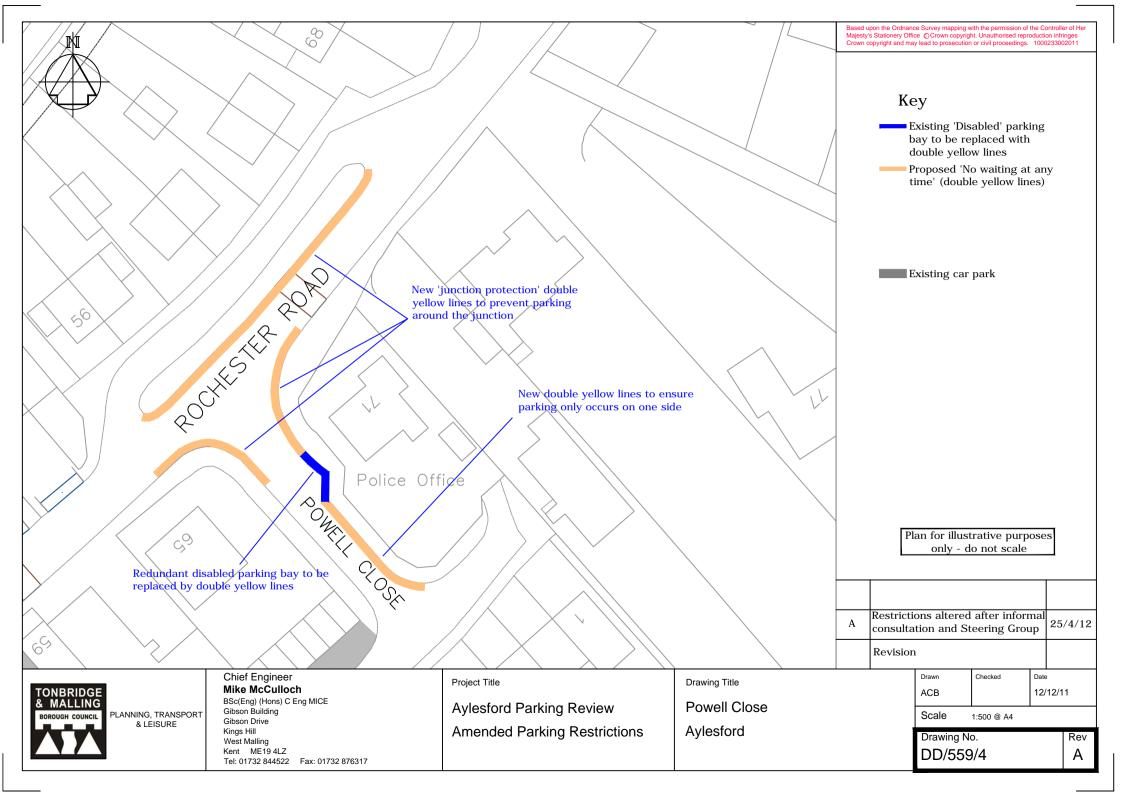












				Based upon the Ordnance Survey mapping with the permission of the Conti Majesty's Stationery Office ©Crown copyright. Unauthorised reproduction Crown copyright and may lead to prosecution or civil proceedings. 100023				infringes	
	w double yellow lines to prevent king around the Village Club car k entrance, which also forms a								
gap to allow passing on Rochester				Key					
					Pror	osed 'N	lo waiting a	t anv	
					Proposed 'No waiting at any time' (double yellow lines)				
					Existing 'Access protection marking'				
36 POCHESTER ROAD Club ROCHESTER LA					Existing car park				
	36 HESTER	Club							
	ROCI.								
$\nearrow$									
New double yellow lines to prevent									
parking around the car park entrance. which also forms a gap to allow passing on Rochester Road									
					Plan for illustrative purposes only - do not scale				
The Old Church									
The Old Church				Α					
					Revision		1		
TONBRIDGE & MALLING	Chief Engineer Mike McCulloch BSc(Eng) (Hons) C Eng MICE	Project Title Aylesford Parking Review	Drawing Title Rochester Road			wn CB	Checked	Date 12/12	2/11
BOROUGH COUNCIL PLANNING, TRANSPORT & LEISURE	Gibson Building Gibson Drive Kinge Hill			1		Scale 1:500 @ A4			
	Kings Hill West Malling Kent ME19 4LZ Tel: 01732 844522 Fax: 01732 876317	Amended Parking Restrictions	ended Parking Restrictions Aylesford			Drawing No. DD/559/5			Rev -

